


# Summary Report: 3<sup>rd</sup>Regional Exchange on Climate Change Adaptation

Dili, Timor-Leste, 29-31 May 2013





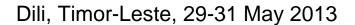








# Summary Report: 3<sup>rd</sup> Regional Exchange on Climate Change Adaptation





**US CTI Support Program Document No 20-USCTI-13** 

#### DISCLAIMER

The views expressed in this document do not necessarily reflect the views of the United States Agency for International Development or the United States Government.

Cover Photo: Tory Read/USAIDCTSP

# **CONTENTS**

CONTENTS	3
ACRONYMS& ABBREVIATIONS	5
ACTIVITY REPORT	6
Introduction	6
Summary of Proceedings	
Results and Actions	
I – Review of CCA policies (from REXI) and how CCA activities support	
2 – Review of status and outcomes of the implementation of REAP in each measured against the CTI-CFF targets and the indicators under the C System)	h country (as TI-CFF M&E
3 – CCA best practices and case studies	
4 – 2013-2017 CTI CCA Roadmap	
5 – Partnership opportunities to support CTI-CFF CCA work	
6 – CCA Marketplace	
7 – Other TWG decisions/actions	II
ANNEXES	14
A1: Agenda	14
A2-1:List of Participants and Resource Persons	
A2-1: Est of a deliparts and Resource Fersons	
A3: Minutes of the 3 <sup>rd</sup> CTI-CFF CCA TWG Formal Meeting	
TWG members and partners present:	
Proceedings:	
I) Background	
, , , , , , , , , , , , , , , , , , ,	
a. Agenda	
b. CCA roadmap, regional and national priority actions and timeline.	
c. M&E system and CCA indicators and attributes	
d. Proposal for sustaining TWG	
e. Review of CCA TWG TOR,	
f. Collaboration with other CTI-CFF TWGs	
g. Collaboration with other regional organizations	
h. Consensus statement defining the CTI-CFF position on CCA that	
future international forums.	
i. Other Matters	-
A3-1. CTI-CFF CCA Roadmap (Draft, 31 May 2013) Executive Summary Error! Book	
Introduction Error! Book	mark not defined.
Summary Status - 2013Error! Book CCA RoadmapError! Book	
Appendix: Status – May 2013 <b>Error! Book</b> A3-2. Indicators for Monitoring the CTI-CFF RPOA GOAL ON CCA	
Indicator 4.1.1:	
Indicator 4.1.2:	
Indicator 4.1.3:	
Indicator 4.1.4:	
Indicator 4.2.1: A3-3 Data Attributes that may be included in the CCA Registry Frror! B	

A3-4. Terms of Reference (TOR) of the CTI-CFF CCA Technical Working Group	78
A3-4a. CCA TWG TOR Annex I: CCA TWG Functions and Tasks	82
A3-4b. CCA TWG TOR Annex 2: Organizational Structure and Lines of Communication	on83
A4: Regional and National CCA Timelines	84
a. Regional Secretariat	84
b. Indonesia	
c. Malaysia	86
d. PNG	
e. Philippines	88
f. Solomon Islands	
g. Timor-Leste	90
A5: List of Presentations	

# **ACRONYMS& ABBREVIATIONS**

ADB Asian Development Bank
CCA Climate Change Adaptation

CT Coral Triangle

CT Countries (Indonesia, Malaysia, Philippines, Papua New Guinea, Solomon Islands, and

Timor-Leste)

CTGI Coral Triangle Global Initiative (WWF)

CTI abbreviated form of CTI-CFF

CTI-CFF Coral Triangle Initiative on Coral Reefs, Fisheries and Food Security

CTSP Coral Triangle Support Partnership

DEC Department of Environment and Conservation (PNG)

GIZ Deutsche GesellschaftfürInternationaleZusammenarbeit (German Society for International

Cooperation)

IMACS Indonesia Marine and Climate Support Project

LEAP Local Early Action Plan

M&E monitoring and evaluation

MECDM Ministry of Environment, Climate Change, Disaster Management and Meteorology

(Solomon Islands)

MEWG Monitoring and Evaluation Working Group NCC National CTI Coordination Committee

NOAA National Oceanic and Atmospheric Administration (US)

PNG Papua New Guinea

RDMA Regional Development Mission-Asia (USAID)

REAP Regional Early Action Plan

REX Regional Exchange

RPOA Regional Plan of Action (CTI-CFF)
RPW Regional Priorities Workshop

SEAFDEC Southeast Asian Fisheries Development Center

SOM Senior Officials Meeting

SPC Secretariat of the Pacific Community

SPREP Secretariat of the Pacific Regional Environment Programme

SSME Sulu-Sulawesi Marine Ecoregion Initiative

SST sea surface temperature
TOR terms of reference
TWG technical working group

UNFCCC United Nations Framework Convention on Climate Change

UPMSI University of the Philippines Marine Science Institute
USAID United States Agency for International Development
USCTI United States Coral Triangle Initiative Support Program

VA vulnerability assessment VSO Voluntary Service Overseas

WWF World Wildlife Fund

# **ACTIVITY REPORT**

#### **INTRODUCTION**

Member countries of the Coral Triangle Initiative on Coral Reefs, Fisheries and Food Security (CTI-CFF) met in Dili, Timor-Leste last 29-31 May 2013 for the 3<sup>rd</sup> Regional Exchange (REX3) on Climate Change Adaptation (CCA).

CTI-CFF (also referred to in this report as CTI) is composed of six countries (CT6), namely, Indonesia, Malaysia, Papua New Guinea (PNG), Philippines, Solomon Islands and Timor-Leste. All six countrieswere represented in this meeting, which focused primarily on reviewing progress in CCA in the region, looking at the lessons learned, and planning for the future.

Goal 4 of the 2010-2020 CTI-CFF Regional Plan of Action (RPOA) is "climate change adaptation measures achieved," under which there are two targets:

Target 1: Region-wide Early Action Plan (REAP) for Climate Change Adaption for the nearshore marine and coastal environment and small islands ecosystems developed and implemented; and

Target 2: Networked National Centers of Excellence on Climate Change Adaptation for marine and coastal environments are established and in full operation.

This activity was designed to provide a forum for the CT6 to report on their implementation of the REAP-CCAagainst indicators under the CTI-CFF Monitoring and Evaluation (M&E) System. It followed on two previous CCA REX's: REXI, held in October 2010 in Indonesia, focused on CCA policy and action and produced the draft framework of the REAP-CCA. REX2, hosted by the

Solomon Islands, was primarily about defining the data, tools and methodologies needed to identify and implement early CCA actions. REX2 resulted in the development of the REAP-CCA, which was finalized and adopted by the CTI-CFF Senior Officials Meeting (SOM) in 2011.

Attended by a total of 53 participants, including 16 official delegates from the CT6, REX3 consisted of three days of workshop activities and the 3<sup>rd</sup>formal meeting of the CCA Technical Working Group (TWG). The TWG meeting was convened to affirm and formally adopt key outputs from the workshop and plan for the long-term sustainability of TWG operations.



Participants with guest speakers and dignitaries at the 3<sup>rd</sup> CTI-CFF Regional Exchange on Climate Change Adaptation held on May 29-31, 2013, in Dili, Timor-Leste. (Photo: EjriaBintiSaleh)

This three-day event had the following specific objectives:

 Review CCA policies discussed inREX1 and assess how the CCA activities supported or contributed to the implementation of these polices;

- Review status and outcomes of the CTI-CFF CCA targets and REAP implementation in each country against the indicators defined under the CTI-CFF M&E System;
- Share CCA practices and case studies from selected Coral Triangle countries;
- Assess gaps and challenges for CCA implementation within the context of CTI-CFF;
- Discuss and agree on how the CTI-CFF CCA Marketplace website can help countries identify and plan CCA priority activities;
- Draw up a 5-year roadmap for implementing the CTI-CFF REAP-CCA from 2013 through 2017,that incorporates the updated national CCA plans of the CT6;
- Identify capacity-building needs in relation to the 5-year roadmap;
- Identify partnership opportunities to support the 5-year roadmap;
- Convene the 3<sup>rd</sup>CCA formal TWG meeting to decide on the following CCArelated operational matters:
  - Endorsement of regional priority actions;
  - Endorsement of the CCA Local Early Action Planning (LEAP) and Integration Guide;
  - Identification and endorsement of CCA partners;
  - Operational protocols of the CCA TWG;
  - Consensus statement/position of CTI-CFF on CCA that may be communicated to the international communitythrough future international forums:
  - Endorsement of 5-year (2013-2017) CCA roadmap.

The meeting was hosted by the Government of the Timor-Leste and conducted by the CTI CCA TWG with assistance from the US CTI Support Program (USCTI). It is the last CCA REX under USCTI, which ends in September 2013.

#### **SUMMARY OF PROCEEDINGS**

The workshop consisted of plenary and breakout sessions that included expert and peer presentations as well as participant discussions and exercises (see Agenda in Annex I [A1].)

Day I included 4 sessions, including the opening session. The opening program, which was later featured on national TV news (TVTL), was graced by several dignitaries, including Timor-Leste Agriculture and Fisheries Minister Mariano Assanami Sabino, who delivered the keynote address, Timor-Leste Secretary of State for the Environment Numinan do Soarse Martins, who officially welcomed the workshop participants, and US Ambassador to Timor-Leste Judith Fergin, who was guest speaker. Other guests included Secretary of State for Forestry Joao Fernandes Cardoso and Philippine Ambassador to Timor-Leste Maria Aileen Bugarin. Mr. Hudson Ata Kauhiona (Solomon Islands/CCA TWG Vice-Chair) formally opened the three-day workshop.

The opening session also included the launching of the Climate Change Adaptation for Coral Triangle Communities: A Guide for Vulnerability Assessment and Local Early Action Planning (LEAP Guide), which was developed by the CCA TWG and Resource Team to assist local governments and communities in identifying strategic and practical actions to address the impacts of climate change.

The rest of Day I consisted of plenary and breakout discussions and exercises focused on taking stock and reviewing the progress of and lessons learned from the CCA work done by the CT6.

Day 2 consisted of 4 sessions designed to identify regional priorities for CCA and develop country roadmaps for CCA implementation. Presentations on the CCA indicators under the CTI-CFF M&E system and the status of REAP implementation as measured against such indicators were key inputs to the day's discussions. In the course of discussions, the countries developed national and regional roadmaps toward achieving their commitments under the REAP through 2017.

On Day 3, the workshop focused on identifying opportunities for partnership to help sustain the region's work in CCA in general and the operations of the CCA TWG in particular. The day's activities included a roundtable discussion on potential partnerships and discussions to finalize the regional CCA roadmap for consideration by the CCA TWG.

The three-day event culminated in the 3<sup>rd</sup> CTI-CFF CCA TWG formal meeting. The meeting, held on 31May 2013, reviewed key workshop outcomes, affirmed country agreements and decisions, and tackled outstanding operational matters pertinent to the CCA TWG.

#### **RESULTSAND ACTIONS**

Below are the key workshopresults and priority actions, which were affirmed, upon further review and deliberation, by the 3<sup>rd</sup>CTI-CFF CCA TWG formal meeting. (See minutes of meeting in Annex 3 [A3]).

#### I -Review of CCA policies (from REXI) and how CCA activities supported such polices

There were a number of policy items that came out of the CCA REXI, and REX3 specifically addressed the following items: (a) reaffirmation of the CTI-CFF leaders' commitment to integrating climate change considerations into their governments' actions, achieving the CCA targets of the CTI-CFF RPOA, and developing and implementing the REAP-CCA; (b) establishment of the CCA TWG and their Terms of Reference(TOR); and (c) commitment to support the development of a Climate Adaptation Funding Marketplace in consultation with the CTI Sustainable Finance Working Group.

In general, based on the workshop's review of the CTI-CFF work in CCA to-date, the development of these policies have moved forward, and through their various CCA programs and activities, the countries have moved forward as well in supporting the CTI-CFF CCA targets and implementation of the REAP-CCA, and in establishing the CCA TWG and defining their TOR. In addition, the countries reiterated their commitment to support the development of the CTI-CFF Climate Change Adaptation Marketplace initiated by the World Wildlife Fund (WWF), which is now available at adaptationmarketplace.org.

Further information on these initiativesis provided under the relevant headings below.

# 2 – Review of status and outcomes of the implementation of REAP in each country (as measured against the CTI-CFF targets and the indicators under the CTI-CFF M&E System)

The countries each presented a progress report on their national CCA program, which highlightedtheir national climate policies and adaptation plans, as well as specific programs that define their responses to immediate climate threats as well as longer-term climate vulnerabilities. A common feature of these plans and programs was to conduct vulnerability assessments (VA) at national and local levels, which reveal a general trend across the region toward increasing atmospheric and sea surface temperatures (SST), sea level rise and more frequent extreme weather events. The countries have mapped out their climate adaptation responses, which are generally contained in "national adaptation programs of action" (NAPA) according to the UN

Framework Convention on Climate Change (UNFCCC). These programs address many of the specific CCA concerns of the CTI-CFF under its RPOA and REAP.

The full country presentations, which also outlined the major capacity gaps and challenges faced by government agencies responsible for CCA in the region, are available at uscti.org. A summary in timeline format was developed by the participants at REX3 and is appended here as Annex 4 (A4).

#### 3 - CCA best practices and case studies

The workshop included a roundtable discussion and "speed dating" exercise that allowed the countries to share some of their experiences in and insights on CCA and their experience so far in using the LEAP Guide, as follows:

- Participants noted the availability of a wide range of VA tools designed for different purposes. In the Philippines, for example, the University of the Philippines Marine Science Institute (UPMSI) has developed "simple" VA tools to assess potential climate impacts on coastal integrity, fisheries and other components of the coastal and marine environment. The choice of VA tool will depend on the purpose of the assessment.
- 2) Indonesia and Solomon Islands related that participants found the LEAP training "too long and complicated." At the piloting of the LEAP training program in two areas in Indonesia two years ago, participants suggested that (a) the LEAP should be adapted to local needs; (b) the activity should not last more than three days; and (c) the information should be presented in a way that is easy for fishers to understand (i.e., using "the local language, not science language"). Indonesia has developed new guidelines based on the LEAP Guide "but modified for our purpose and not too complicated." They plan to implement these guidelines under the IMACS (Indonesia Marine and Climate Support) Project. PNG has also initiated their own local community-based CCA planning, which the government coordinates through their NGO partners the plans are each written in the community's own language.
- 3) Malaysia underscored the importance of cooperation between government and the communities and took special note of the Solomon Islands' community-based approach: "Before you go in, it is important to perform social learning assessment and find out what will interest the communities to participate."
- 4) Community-based adaptation appears to be the preferred approach in most countries. Timor-Leste noted that "communities have done their own climate adaptation, even if they don't understand what climate change is." Even so, the adaptation capacity of communities, as well as the governments' climate response capacity, needs to be strengthened. Solomon Islands in particular described community engagement as "a big challenge you have to know the local structures and know the right people, the people you need to engage."

#### 4 - 2013-2017 CTI CCA Roadmap

A significant portion of the workshop was spent on developing a 5-year (2013-2017) roadmap for implementing the CTI-CFF REAP-CCA that incorporates the updated national CCA plans of the CT6. The draft country and regional roadmaps that resulted from the discussions were compiled in one document called "CTI CCA Roadmap," which is appended here as Annex 3-I (A3-1). The countries agreed to review and finalize this document based on the following timeline, which targets the Regional Priorities Workshop (RPW) to be held in Manado, Indonesia on 20-22 August 2013 as the TWG's deadline for finalizing the roadmaps.

Actions	Timeline	Notes
Resource Team sends out CCA roadmap to countries for review	June 7	Add executive summary Add recommendations

Actions	Timeline	Notes
Countries review CCA roadmap	June 7 – July 14	Appendix: Status (from Excel spreadsheet) – Countries should record the title of each national policy that they count so there will be no double counting in the future.
Countries submit reviewed/revised CCA roadmap to Resource Team	July 15	
Pre-press production (copy editing and layout) of roadmap	July 15-August 14	
Printing of roadmap	August 15-18	
Presentation of roadmap at RPW, Manado Indonesia	August 20-22	The body agreed that the presentation of the roadmap should be done by "someone who participated in this workshop," and that the Chair and Vice-Chair should represent that CCA-TWG at the RPW.

#### 5 - Partnership opportunities to support CTI-CFF CCA work

The workshop explored opportunities for partnership with a number of organizations, including:

- I) US National Oceanic and Atmospheric Administration (NOAA) NOAA has an ongoing partnership with USAID/Philippines and USAID/Timor-Leste and a two-year project that supports CCA in the Pacific Islands, including PNG and Solomon Islands that will deliver climate information and products to inform CCA. The agency is also working with the United States Agency for International Development (USAID) Regional Development Mission-Asia (RDMA) to develop a new technical assistance agreement for the Asia-Pacific region, including CTI.
  - a. One area of NOAA's work that Indonesia, in particular, expressed interest in is the deployment of ARMS (autonomous reef monitoring structures) to assess and monitor long-term trends in reef cryptobiota and carbonate chemistry (ocean acidification). Ms Britt Parker (NOAA) promised to put them in contact with the scientists involved in the project.
  - b. PNG suggested that NOAA should link up and coordinate with the CCA focal point in their CTI-CFF National Coordination Committee (NCC) to facilitate communication "because we have so many NOAA people all over the place and if we ask them for information nobody thinks we have the authority." Ms Parker said she will make sure that the PNG NCC is involved in NOAA activities in the country and "if there is something that NOAA is working on that you haven't been able to access, we can address that."

Timor-Leste inquired if NOAA could assist with their plan to set up a Climate Change Center. Ms Parker said the question could probably be addressed through the partnership with USAID/Timor-Leste.

2) Asian Development Bank (ADB) – ADB has an ongoing project (TA 7753 Strengthening Coastal and Marine Resources Management in the Coral Triangle of the Pacific) that provides technical assistance and commodity support (but not infrastructure) to five Pacific countries and is looking at supporting PNG, Solomon Islands and Timor-Leste in the following areas: (a) PNG: NIPAS policy, climate change reef policy, provincial climate change policy; (b) Solomon Islands: National climate change policy, climate change plan of action, climate change integration in provincial plans; and (c) Timor-Leste: Department of Climate Change (and possibly the climate change center), climate change

considerations in strategic development, CCA plan, policy analysis and adaptation legal framework development. Funds may be channeled through NGOs (preferably local NGOs).

- a. In Solomon Islands, ADB has approved funding for Isabel and Malaita as well as for the hiring of a GIS person assigned to the Ministry of Environment, Climate Change, Disaster Management and Meteorology (MECDM).
- b. Negotiations are underway for ADB to provide funding for the WorldFish Center to maintain and manage the CT Atlas (ctatlas.reefbase.org) and continue to provide GIS assistance to the CT6. TA 7753 is under the ADB CTI Pacific Program and does not cover Indonesia, Malaysia and the Philippines.
- 3) Voluntary Service Overseas (VSO) VSO is not currently an official partner of CTI-CFF but hopes to be in the future. The organization is involved primarily in capacity development and is now building its program on CCA. It does not come with funding but provides experienced, professional volunteers to assist capacity building in developing countries.
- 4) **Deutsche Gesellschaftfür Internationale Zusammenarbeit** (GIZ/German Society for Development Cooperation) GIZ has expressed interest in supporting the CTI-CFF in conservation planning and M&E, primarily through the Sulu Sulawesi Marine Ecoregion (SSME) Initiative.

#### 6 - CCA Marketplace

A joint project of WWF Australia and EcoAdapt and supported by the Coral Triangle Support Partnership (CTSP) and USAID, the Coral Triangle Adaptation Marketplace (adaptationmarketplace.org) was developed to connect investors with project implementers according to matchmaking criteria in an interactive and supported forum, thus increasing the number of adaptation initiatives implemented in the Coral Triangle region. Participants offered the following suggestions for improving the Marketplace:

- Noting that the website has a submission from Timor-Leste that the government has no knowledge of, the Timor-Leste delegation wanted to know if safeguards are in place to prevent unauthorized submissions on behalf of governments. It was pointed out, however, that the Marketplace is primarily a "matchmaking site," a tool for making the connection between proposer and funder and that once the connection is made, it is up to the parties concerned to go through the necessary procedures to make a successful match.
- 2) A mechanism to track successful matches would be useful.
- 3) There is a need to define the parameters and mechanisms for the submission and approval of proposals. The Regional Secretariat suggested that the RPW would be a good opportunity to discuss the matter.
- 4) The website is semi-moderated and requires resources to maintain. As part of the CTI-CFF financing mechanisms, it should be included in discussions on capacity needs.

#### 7 - Other TWG decisions/actions

During their 3<sup>rd</sup> formal meeting, the TWG:

- Agreed to endorse to the M&E Working Group (MEWG) the revised set of indicators shown in Annex 3-2(A3-2).
- Adopted the CCA TWG TOR, as reviewed and revised during the meeting (see Annex 3-4[A3-4]).
- Noted the following recommendations for sustaining the CCA TWG:
  - The TWG should directly discuss with interested organizations possible opportunities for partnership. These organizations include the VSO,

- GIZ, Southeast Asian Fisheries Development Center (SEAFDEC) and WWF Coral Triangle Global Initiative (CTGI).
- In addition to partner support, the CCA TWG should also look at mobilizing country support.
- The Regional Secretariat should assist the CCA TWG in seeking short-term funding from WWF-CTGI to support their operation until end-2013 and in looking for new partners for next year. Should a new partner come on board before the next SOM, funding could be coursed through existing CTI-CFF partners, such as WWF, The Nature Conservancy and Conservation International.
- o The proposal (to the RPW) for sustaining the CCA TWG should:
  - Recognize USCTI support and explore the possibility of continuing such support.
  - Include recommendation to continue the CCA TWG's relationship with the Resource Team to ensure that "we will continue to have resource persons within our network who have been involved in our work from the outset."
  - Note the Regional Secretariat's plan to employ a coordinator for each of the CTI-CFF thematic TWG who can help sustain CCA TWG activities.
- Acknowledged Timor-Leste for their offer to host SOM10 (2014)
- Noted that the Regional Secretariat has yet to receive written confirmation of the Philippine offer to host SOM9 (2013). The Philippine delegation said they will consult with their NCC and will have an answer in a week's time.
- Agreed that the current CCA TWG Chair (Indonesia) and Vice-Chair (Solomon Islands) will retain their positions until December 2013 and that after December 2013 and confirmation by SOM9, Solomon Islands will serve a one-year term as Chair, and either Malaysia or the Philippines will serve a similar term as Vice-Chair. Every year thereafter, the Vice-Chair will take over as Chair and a new Vice-Chair will be elected. The above-named countries will confirm acceptance of their election after consultation with their respective NCCs/home agencies.
- Agreed that the venue of annual TWG meetings should be decided two years in advance.
- Noted the Regional Secretariat's plan to designate a regional coordinator for each of the CTI thematic TWGs
- Agreed that the Chair or Vice-Chair will communicate with the other TWG chairs and vice-chairs.
- Agreed to pursue collaboration, as appropriate, with the Secretariat for the Pacific Community (SPC) and possibly the Secretariat of the Pacific Regional Environment Programme (SPREP).
- Agreed that the Philippines (Mr. Christopher Yu) and Timor-Leste (Mr. Rui Pinto)
  will prepare a draft consensus statement on CCA that can be considered by the
  CTI-CFF Council of Ministers for endorsement to the UN Climate Conference,
  possibly in 2014.
- Agreed to forward CCA TWG matters to the following upcoming regional events:
  - 2<sup>nd</sup>RPW to be held on 20-22 August 2013 in Manado, Indonesia -- CCA TWG roadmap and other REX3 outputs; potential partnerships and collaboration with partner organizations
  - o SOM9 Election of CCA TWG Chair and Vice-Chair
- Noted the availability of the LEAP Guide and agreed to communicate to the USCTI Program Integrator (Mr. William Jatulan) their distribution requirements (number of copies).

The minutes of the 4th CTI-CFF MPA TWG formal meeting are appended in this report as Annex 3 (A3),

# **ANNEXES**

#### AI: AGENDA

(As published; does not reflect changes made during the conduct of the regional exchange)

Day I: Wedn	nesday, May29 – Taking Stock	Hotel Timor	Dili, Timor-Leste
8:00 – 8:30	Registration		
8:30 - 10:00	Session 1: Opening Session/Program		Lead: Timor-Leste
	BREAK&GROUP PHOTO	)	
	Review and agreement of CCA REX objectives, agenda, and expected outputs		
10:30-11:30	<ul> <li>Session 2: Historical Timeline of CCA in the Coral Triangle</li> <li>Activity: Develop an Historical Timeline of CCA in the Coral Triangle</li> <li>Regional agreements/frameworks/plans (e.g. REAP) developed</li> <li>National policies/laws/regulations/plans/strategies/projects</li> <li>Local adaptation projects and activities</li> <li>Other CCA-related activities: regional/national exchanges, training, workshops, conferences</li> </ul>	Country delegations should come to REX with a list of activities at regional, national and local levels - specifics to put on the timeline.	Lead: Facilitators
11:30 – 12:00	Session 3: Lessons from national CCA efforts Country Presentations: Present national policies and plans and institutional arrangements for CCA  Successes, challenges, and lessons learned	Country delegations should come prepared to make 15 minute presentations on national level CCA implementation	Lead: Malaysia
	LUNCH		
13:00 – 14:30	Session 3: Lessons from national CCA efforts (cont'd)		
14:30 – 15:00	Session 4: Lessons from community adaptation efforts Roundtable Discussion: Countries provide highlights of community adaptation efforts	Country delegation should come prepared to talk about local level CCA implementation with the delegation from the other countries	Lead: PNG
	BREAK		
15:30 – 17:00	Session 4: Lessons from community adaptation efforts (cont'd) Activity: Speed dating to share experiences (three pairings of 15 min each for countries to ask each other questions and share experiences) – donors and resources persons can join groups to listen and learn.		

Day 2: Thurs	sday, May 30 – Setting Regional Priorities	Hotel Timor	Dili, Timor-Leste
8:30 - 9:00	RECAP		
9:00 – 10:15	Session 5: Measuring Progress and Setting Targets Presentation: Status of REAP implementation based on inputs from country preparation Presentation: CTI M&E System: CCA Indicators and Targets and Roadmap template  Facilitated Discussion: Policy review, REAP implementation, Brainstorming on catalytic events for setting priorities  Country Breakouts: Setting targets for CCA indicators	Analysis of pre-REX country preparations	Lead: Solomon Islands
	BREAK		
10:30 – 12:00	Session 6: Regional CCA Roadmap Country Breakouts: Identify actions to achieve national and local targets Country Report Outs: Countries report out on highlights of roadmap Facilitated Discussion: Identify actions to achieve regional targets	Targets set in session 5 will be used to develop the CCA Roadmap using a template	Lead: Indonesia
	LUNCH		
13:00 -15:00	Session 7a: Capacity Development Needs  Activity: Group discussion starting with a round the room giving each delegation an opportunity to speak to their capacity development needs  Country Breakout: Update Roadmap	Country delegations should bring specific capacity building requests if they have them	Lead: Philippines
	BREAK	<u>I</u>	1
15:30 – 17:30	Session 7b: Funding Needs (cont'd)  Activity: Group discussion starting with a round the room giving each delegation an opportunity to speak to their funding needs  Country Breakout: Update Roadmap	Country delegations should come prepared to discuss funding gaps if possible.	

Day 3: Frida	y, May 31 – Developing Partnerships	Hotel Timor	Dili, Timor-Leste	
8:00 - 8:30	Recap			
8:30 – 10:30	<ul> <li>Session 8: Partnership Opportunities</li> <li>Activity: Round table discussion of opportunities and partnership to support CCA Roadmap implementation.</li> <li>What are ongoing and planned activities in the region and opportunities for collaboration?</li> <li>What opportunities to meet specific needs identified in the roadmap?</li> </ul>	Based on Sessions 6 and 7 can we begin to match needs with opportunities and capture the possibilities for the Roadmap	Lead: NOAA, PI	
	BREAK			
10:45 – 12:00	Session 9: Finalizing the Regional CCA Roadmap Activity: Working together with Roadmap projected; finalize a Roadmap for the consideration of the CCA TWG.		Lead: Indonesia, Solomon Islands	
LUNCH&PRAYER				
14:00 –17:30	Session 10: CCA TWG Meeting and Closing Session			

#### A2-1: LIST OF PARTICIPANTS AND RESOURCE PERSONS

#### 3rd CTI-CFF Regional Exchange on Climate Change Adaptation, Dili, Timor Leste May 29-31, 2013

#### **Participant List**

#### **INDONESIA**

#### Widayati, Tri

Head of Sub Directorate of Climate Change Adaptation Tools, Ministry of Environment, Directorate for Climate Change Adaptation JL. DI. PanjaitanKav. 24 B-Building, 6 FL. lakarta, Indonesia

Tel: +62 21 859 04934 / +62 81 1983286

Email: twiday@gmail.com

#### **MALAYSIA**

#### Abdul Rahman, Mohammed Zaini

Deputy under Secretary MOSTI/ National Oceanography Directorate Level 6, Block C4, Complex C, Federal Government Administrative

Centre 62662 Putrajaya Malaysia Tel: +60388858203

Email: zaini@mosti.gov.my

#### Amir, Ahmad Aldrie (Dr)

Senior Lecturer Institute for Environment and Development (LESTARI) University Kebangsaan Malaysia 43600 Bangi, Selangor, Malaysia

Tel: +603 89217643 / +603 892 14144 Email: aldrie@ukm.my, aldrie@gmail.com

#### MD Shah, Amri

Research Officer National Hydraulic Research Institute of Malaysia (NAHRIM) LOT 5377, Jalan Putra Permai, 43300 Seri Kembangan

Selangor Malaysia Tel: +60199965748

Email: amri@nahrim.gov.my

#### Saleh, Ejria Binti (Dr.)

University Malaysia Sabah Borneo Marine Research Institute, University Malaysia Sabah Jln. UMS 88400 Kota Kinabalu Sabah Malaysia

Tel: +6088 320000@#2594 Email: ejsaleh@ums.edu.my

#### **PAPUA NEW GUINEA**

#### Losi-Yawingu, Luanne

Senior Policy Analyst Office of Climate Change and Development P.O. Box 4017 Boroko National Capital District, Papua New Guinea

Tel: +675 7133 7180

Email: lulan243 I@hotmail.com

#### Rei, VagiLeke

Manager

Department of Environment & Conservation P.O. Box 6601 Boroko, Papua New Guinea

Tel: +675 717 11138 Email: Rei.vagi@gmail.com

#### **PHILIPPINES**

#### Yu, Christopher Mariano Tanco

Development Management Officer Climate Change Commission 16 Young St., Corinthian Gardens, Quezon City, Philippines Tel: +639 277908745 Email: kestertle@gmail.com

#### **SOLOMON ISLANDS**

#### Kauhiona, Hudson Ata

Deputy Director Climate Change Division, Ministry of Environment, Climate Change, Disaster management and Meteorology (MECDM) P.O. Box 21, Honiara, Solomon Islands

Tel: +677 24074

Email: hkhiona@yahoo.com

#### Oeta, Janet Saeni

Research Analyst World Fish Center - Solomon Islands Office P.O. Box 438 Honiara, Solomon Islands Tel: +677 25090

Email: J.Oeta@cgiar.org

#### **TIMOR LESTE**

#### Official delegates

#### Bareito, Henrique Simao

**FMRIA Senior Staff** National Directorate for Fisheries and Aquaculture (NDFA), The State Secretary for Fisheries, MAF

#### Da Silva, Fernando

**EAFM Focal Point for Timor Leste** National Directorate for Fisheries and Aquaculture (NDFA), The State Secretary for Fisheries, MAF

Timor Leste Tel: +670 734 1632

Email: Dasilvafernando58@yahoo.com

#### De Jesus, Antonio

NDFA Senior Staff National Directorate for Fisheries and Aquaculture (NDFA), The State Secretary for Fisheries, MAF

#### Marques, Fidelino Sousa

CTI National Focal Point for Timor Leste National Directorate for Fisheries and Aquaculture (NDFA), The State Secretary for Fisheries, MAF Timor Leste

Tel: +670 727 9546

Email: fismar79@yahoo.com

#### Reis Pires, Rui Dos

CCA Focal Point for Timor Leste The State Secretary for Environment, Ministry of Commerce,

Industry and Environment

Timor Leste

Tel: '+6703331118, +670 726 2667 Email: Eveleye69@yahoo.com

#### Xavier, Flaminio

Chief of Department for Biodiversity Research The State Secretary for Environment, Ministry of Commerce, Industry and Environment NNC of MCIE, Fomento Building 1st Floor, Rua. Dom Aleixo Corte-Real, Mandarin Dili, Timor Leste

Tel: +6707379940, +41 795 035 616

#### **Other Timor-Leste Government** participants/guests

#### Amaral, Demetrio de Carvalho

Gab. SEMA, Fomento, Dili Timor-Leste

Tel: +670 7232851

#### Barbosa, AdaoSoares

Climate Change National Focal Point for Timor Leste The State Secretary for Environment, Ministry of Commerce, Industry and Environment NNC of MCIEDili, Timor Leste

#### Do CeoGuterres, Maria Odete

Advisor for Ministry of Agriculture and Fisheries Ministry of Agriculture and Fisheries (MAF) Tel: +670 77301575

Email: guterreso@ymail.com

#### Fernandes, Augusto

National Director of NDFA National Directorate for Fisheries and Aquaculture (NDFA), The State Secretary for Fisheries, MAF Timor Leste Tel: +670 7312302

Email: fernandesa50@yahoo.com

#### Ferreira, Anacleto Bento

Chefe Gabinete **SEMA** 

Fomento, Dili, Timor-Leste

Tel. +670 7012248

Email: secretariaestadomeioambiente@gmail.com

#### **Fontes, Lourenco Borges**

Director General of Ministry of Agriculture and Fisheries Ministry of Agriculture and Fisheries (MAF) Timor Leste Tel: +670 77312310

Email: risonlia l @yahoo.com

#### Martins, Nominado S. "Buras"

Sec Estado Ambiente Tel: +670 7045045

#### Soares, Clemente

Adviser for Secretary State of Environment **MCICA** 

Mandarin, Timor-Leste Tel: +670 7461310

#### Soares, Joao Carlos

Director General of Environment The State Secretary for Environment, Ministry of Commerce, Industry and Environment NNC of MCIE

#### Ximenes, Mario Francisco Correia

Directorate for International National Directorate of Environment Affairs International.

The State Secretary for Environment, Ministry of Commerce, Industry and Environment NNC of MCIE, Dili, Timor Leste Tel: +670 3331118, +670 7245163, +670 7304166

Email: ximenesmario@yahoo.com

#### **INTERIM CTI-CFF REGIONAL SECRETARIAT**

#### Sapari, Agus

Staff on Ministry of Marine Affairs and Fisheries, Staff on Interim CTI-CFF Regional Secretariat Ministry of Marine Affairs and Fisheries, Indonesia in charge on Interim Regional Secretariat

Jalan Medan Merdeka Timur No.16 Mina Bahari Building 7 FL., JakartaIndonesia

Tel: +628 17801805 Email: stefagas@gmail.com

#### Rukma, Arwandrija

Regional Coordinator Interim CTI-CFF Regional Secretariat Gedung Mina Bahari III, Lantai 9 Jl. Medan MerdekaTimur No. 16 Jakarta 10110, Indonesia

#### Yudiarso, Permana

Officer, Interim Regional Secretariat Interim Regional Secretariat CTI-CFF Directorate of Spatial Planning for Marine, Coast and Small Island, Ministry of Marine Affairs and Fisheries, The Republic of Indonesia, The 3rd Minabahari Building, 9 FL., Jalan Medan Merdeka Timur No. 16 Jakarta Pusat 10110 Indonesia Tel: +628 129286254

#### PARTNERS/RESOURCE PERSONS

#### **ASIAN DEVELOPMENT BANK**

Email: Permana.yudiarso@gmail.com

#### Amaral, Aleixo Leonito

ADB CT Pacific Program Timor-Leste

#### Cola, Raoul

ADB CT Pacific Program **Philippines** 

#### Tamayo, Lea

ADB CT Pacific Program

#### **Philippines**

#### **CORAL TRIANGLE CENTER**

#### Fitriana, Ria

Learning & Network Coordinator Coral Triangle Center Jalan DanauTamblingan No. 78 Sanur Denpasar, Bali, Indonesia Tel: +62 361289338

#### Subijanto, Johannes

**Deputy Director** Coral Triangle Center Jalan Danau Tamblingan No. 78 Sanur Denpasar, Bali, Indonesia Tel: +62 8121053075

#### Widodo, Hesti Handayani Widiastuti

Training & Learning Manager Coral Triangle Center Jalan Danau Tamblingan No. 78 Sanur Denpasar, Bali, Indonesia Tel: +62 361289338 Email: hwidodo@coraltrianglecenter.org

#### **CORAL TRIANGLE SUPPORT PARTNERSHIP**

#### Mohan, Candice

Country Director CTSP Conservation International Timor Leste Tel: 670 331 30000,+670 718 2054 Email: c.mohan@conservation.org

#### Pinto, Rui

Project Manager Government support, Interpreter and general trouble-shooter CTSPTimor Leste Tel: +6707363220 Email: ruimiguelpinto@yahoo.com.br

#### Soares, Imaculada

Office AdministratorLogistics. Admin Support and General Trouble Shooter **CTSP** 

#### **NATIONAL OCEANIC AND ATMOSPHERIC ADMINISTRATION**

#### Parker, Britt-Anne Anderson

Climate Coordinator National Oceanic and Atmospheric Administration NOAASSMC4, N/ORMI, Rm 10329 1305 East West Hwy, Silver Spring, MD 20910 USA

Tel: +I 30I 563 I 193 Email: Britt.Parker@noaa.gov

# US AGENCY FOR INTERNATIONAL DEVELOPMENT

#### Cairns, Christina

USAID/Timor-Leste

#### Da Silva, Flavia A.

USAID/Timor-Leste Tel: +670 77305086 Email: fdasilva@usaid.gov

#### Guterres, Cristovao

DOC Specialist USAID/Timor-Leste Farol Timor-Leste Tel: +670 77326212

#### **US EMBASSY TIMOR-LESTE**

#### Fergin, Judith

Ambassador US Embassy Timor-Leste

# US CTI SUPPORT PROGRAM INTEGRATOR

#### Collier, Peter

Chief of PartyUS CTI Support Program Integrator Chartered Square Building 29th Floor, Unit 2902 152 North Sathorn Road, Bangrak BangkokThailand

Tel: +6687 684 7110 Email: pcollier@uscti.org

#### Courtney, Catherine

Senior Marine Environmental Scientist USCTI Support Program Integrator 737 Bishop St. Suite 3010Honolulu HI 96813 USA

Tel: +I 808 44I 66I2

Email: Kitty.courtney@ttemi.com

#### Jatulan, William

Senior Regional Coordinator US CTI Support Program Integrator Cebu City, 6000 Philippines

Tel: +63 9193217592 Email: wjatulan@uscti.org

#### Pakzad, Amin

Finance Manager US CTI Support Program Integrator Chartered Square Building 29th Floor, Unit 2902 152 North Sathorn Road, Bangrak, Bangkok 10500, Thailand

Tel: 662-637-8517/18/19 Fax: 662-637-8520

Email: amin.pakzad@tetratech.com

#### Sia, Asuncion

Documenter Email: overseas@oneocean.org, ciony.sia@gmail.com

#### **OTHERS**

#### Burns, Vanessa Anne

Doctoral Student University of Oxford Department of Geography and The Environment Ouce, South Parks Road, Oxford OX13QY Oxfordshire, United Kingdom Tel: +61 0439 478 577

Tel. +61 0437 4/6 3//

 ${\bf Email: vanessa.burns@ouce.ox.ac.uk}$ 

#### Cullinane, Russell Martin

Asia Pacific Regional Climate Change Programme Development and Funding advisor VSO (Voluntary Service Overseas) Jalan Tukad Ayung No.36 Renon Denpasar Bali Indonesia

Tel: +62 811 295 395

Email: Russell.cullinane@vsoint.org

#### Martins, E.

Jornal Independente Dili, Timor-Leste

#### McNaughton, Rowena

Jornal Independente Dili, Timor-Leste

#### Stevenson, Todd C.

Tel: +1 503 752-1584

Email: tcstevenson@gmail.com,

#### A2-2: PARTICIPANTS BREAKDOWN BY GENDER AND ORGANIZATION

#### A.4.I. Gender

Country Delegates			
Male	12	75%	
Female	4	25%	
TOTAL	16	100%	
Partners/Resource Persons/Other Timor-Leste Government Participants, Observers and Guests			
Male	23	62%	
Female	14	38%	
TOTAL	37	100%	
OVERALL TOTAL			
Male	35	66%	
Female	18	34%	
TOTAL	53	100%	

### **A4.2.**Country Delegates' Institutions

Government	26	49%
Academe, private sector, NGOs and CBOs	27	51%
TOTAL	53	100%

#### A3: MINUTES OF THE 3rd CTI-CFF CCA TWG FORMAL MEETING

#### Minutes of 3rd CTI-CFF CCA TWG Formal Meeting

Hotel Timor, Dili, Timor-Leste 31 May 2013

#### TWG members and partners present:

Tri Widayati (Indonesia/Chair) Johannes Subijanto (Indonesia) Mohamed Zaini Bin Abdul Rahman (Malaysia) Luanne Losi (PNG) Christopher Yu (Philippines)

Hudson Ata Kauhiona (Solomon Islands/ Vice-Chair)

Fidelino Sousa Marques (Timor-Leste)
Rui Dos Reis Pires (Timor-Leste)

Rui Pinto (Timor-Leste)

AgusSapari (Regional Secretariat)
PermanaYudiarso (Regional Secretariat)
ArwandrijaRukma (Regional Secretariat)
Catherine Courtney (PI)
Peter Collier (PI)
Britt Parker (NOAA)
Raoul Cola (ADB)
Russell Martin Cullinane (VSO)

William Jatulan (PI)

#### **Proceedings:**

The meeting was called to order at 2:05pm with Ms Tri Widayati (Indonesia/Chair) and Mr. Hudson Ata Kauhiona (Solomon Islands/Vice-Chair) presiding. This was the 3<sup>rd</sup> formal meeting of the CCA TWG. It was held on the last day of the three-day (29-31 May 2013) 3<sup>rd</sup> CTI Regional Exchange on Climate Change Adaptation (CCA) in Hotel Timor, Dili, Timor-Leste.

#### 1) Background.

On request by the Chair, the CCA REX3 secretariat (Mr. William Jatulan/PI) presented the following meeting agenda, which the body adopted without objection:

#### a. Agenda

- Matters arising from previous meetings/conference calls, including issues arising from the 2<sup>nd</sup> CCA TWG formal and informal meetings that were held in Jakarta, Indonesia on 22 October 2012 and 25 October 2012, respectively, and various conference calls and other discussions that followed.
- **CCA roadmap**, including regional and national priority actions and timeline.
- Monitoring and evaluation (M&E) system and CCA indicators and attributes, including:
  - Role of the Coral Triangle (CT) Atlas role in managing data and status of memorandums of understanding (MOUs)
  - Outstanding issues on indicators for RPOA Goal 4 on CCA, as follows:
    - 4.1.1 Include "programs" in the definition?
    - o 4.1.2 Include "programs" in the definition?

- 4.1.3 Agree on one reporting level per country? (Indonesia and PNG proposed two levels)
- 4.1.4 How to access GLOMIS
- 4.2.1 CCA registry maintain indicator?
- Proposal for sustaining TWG, including:
  - Identification and endorsement of new partners to support CCA TWG beyond the life of USCTI
  - o CCA Regional Coordination
- Review of CCA TWG Terms of Reference (TOR), including election of Chair and Vice-Chair.
- Collaboration with other CTI-CFF TWGs, including considerations a Regional Secretariat plan to designate a Regional Coordinator for each thematic TWG.
- Collaboration with other regional organizations (e.g. Secretariat of the Pacific Community [SPC], Secretariat of the Pacific Regional Environment Programme [SPREP], etc.).
- Consensus statement defining the CTI-CFF position on CCA that the CT6 can take to future international forums
- Other Matters

#### 2) Discussion

- a. Matters arising from previous meetings/conference calls
  - Endorsement of CCA TOR. Mr. Jatulan informed the body that the TOR and the CCA indicators were not endorsed during the 8th Senior Officials Meeting (SOM8) in Kuala Lumpur, Malaysia in November 2012. The reason for this is that the delegate from PNG (Job Opu) was not the official representative when the CCA TWG discussed the TOR and the CCA indicators during its 2nd meeting in Jakarta last October 2012. The TWG Vice Chair (Agnetha Vave-Karamui) sent a follow up email to the PNG NCC focal point (Kay Kalim) to clarify PNGs reservations but received no response yet. As such, these matters should be clarified during this meeting when the CCA TWG discusses the TOR and CCA indicators with PNG already officially being represented here through Luanne Losi.
  - Considerations for upcoming regional events. The Regional Secretariat (Mr. PermanaYudiarso) reminded the body about the following important CCA TWG inputs to upcoming regional CTI-CFF events:
    - CCA TWG roadmap and other key outputs from the just concluded CCA REX3 and this CCA TWG meeting — These can be important inputs to the 2<sup>nd</sup> Regional Priorities Workshop (RPW) to be held on 20-22 August 2013 in Manado, Indonesia.

- Election of CCA TWG Chair and Vice-Chair This body's decision on the next CCA TWG Chair and Vice-Chair should be submitted to SOM9, which will be held later this year.
- Collaboration with other institutions This body's decision on this matter needs to be taken up at the RPW.
- Host-country of SOM9 The Regional Secretariat has not received confirmation on the Philippine Government's offer to host. The Philippines (Mr. Christopher Yu) said they will consult with the NCC and "hopefully we can submit a formal intent next week."
- Timor-Leste Government's offer to host SOM10. The Chair acknowledged the Timor-Leste Government's offer to host the SOM (SOM10) in 2014.

#### b. CCA roadmap, regional and national priority actions and timeline.

The body noted that the CCA roadmap from the just concluded REX3 (Annex 3-I [A3-1]) needs to be reviewed and finalized in time for the RPW in August 2013. They agreed on the following timeline:

Actions	Timeline	Notes
Resource Team sends out CCA roadmap to countries for review	June 7	Add executive summary Add recommendations
Countries review CCA roadmap	June 7 – July 14	Appendix: Status (from Excel spreadsheet) — Countries should record the title of each national policy that they count so there will be no double counting in the future.
Countries submit reviewed/revised CCA roadmap to Resource Team	July 15	
Pre-press production (copy editing and layout) of roadmap	July 15-August 14	
Printing of roadmap	August 15-18	
Presentation of roadmap at RPW, Manado Indonesia	August 20-22	The body agreed that the presentation of the roadmap should be done by "someone who participated in this workshop," and that the Chair and Vice-Chair should represent that CCA-TWG at the RPW.

- c. M&E system and CCA indicators and attributes.
  - Role of the CT Atlas in managing data and status of MOUs. Noting
    that the CT Atlas will include not only CCA indicator data but all CTI-CFF
    indicator data, the body agreed they could not "make any decision about the
    CT Atlas" but said they "will be happy to use the CT Atlas when it is already
    in place."

- Indicators for RPOA Goal 4 on CCA. The body reviewed each of the indicators and agreed to endorse to the Monitoring and Evaluation Working Group (MEWG) the revised set of indicators shown in Annex 3-2 (A3-2). In summary, they agreed that:
  - "Programs" should be included in the descriptions of Indicators 4.1.1
     and 4.1.2 to give countries flexibility in what they report
  - "Program" refers to "the implementation of policies, framework or strategies that may result in new policy recommendations or implementation of specific activities at the local level"
  - The timeline of each program should be reported under Indicator 4.1.1
     and 4.1.2
  - The number of programs may decrease once a program is completed, so to avoid confusion, agreements, programs, frameworks and plans should be counted and reported separately.
  - For 4.1.3, in addition to percentage, each country will report the number, names and Lat-Long coordinates of local governments that have integrated CCA in local governance, and each country will determine what level of implementation to report. This will allow country data to be included in the CT Atlas and displayed on the CT map as polygons to show that implementation is happening and where it is happening, and to graphically illustrate implementation at a regional scale.
  - o For Indicator 4.1.4, GLOMIS (Global Mangrove Database and Information System at glomis.com) would be a useful resource, but the CT Atlas already includes mangrove data. (The countries agreed to verify with their respective NCCs (National Coordination Committees) whether these are GLOMIS data, what scale was used and how current the data are. They also noted the need for information on how to access GLOMIS data.)
  - The original description of Indicator 4.2.1 (a national institution within CT6 designated and networked at the regional level to address climate change adaptation coordinated with national government support) is a more accurate measure of Target 4.2 (networked national centers of excellence on CCA for marine and coastal environments established and in full operation) and should be reinstated. (The body agreed with Malaysia's [Mr. Mohamed Zaini Bin Abdul Rahman] observation that the original intent was for each country to designate one center of excellence for CCA that will be supported by government and the six CCA COE will be networked regionally to promote cross-training, information exchange etc. among the CT6, which can be hosted by any of the six COEs.)
    - The Regional Secretariat (Mr. Agus Sapari) informed the body that they will maintain on the CTI-CFF website (coraltriangleinitiative.net) an experts directory that will include resource persons across all RPOA themes. Data attributes that may be included in the registry are shown in Annex C (Error!

- Reference source not found.). (The registry/directory however will not be used as an indicator for Target 4.2.)
- Mr. Sapari also encouraged the TWGs to make use of the CCA workspace on the CTI-CFF website.

#### d. Proposal for sustaining TWG

- Identification and endorsement of new partners to support CCA TWG beyond the life of USCTI. On request by the Chair, Mr. Jatulan explained this that agenda item was intended to (I) inform the CCA TWG about the offer of support from the WWF Coral Triangle Global Initiative (CTGI) and discuss ways for the CCA TWG to engage with WWF CTGI, and (2) determine if potential partners that have shown interest in supporting CTI-CFF can be tapped to support the CCA TWG "so we can initiate the process of formally recognizing these new partners."
  - Mr. Yudiarso said that while the Regional Secretariat has not received a proposal specifically to support the CCA-TWG, a number of organizations have indicated in their interest in becoming partners with the CTI-CFF. These include the Voluntary Service Overseas (VSO), GIZ (German Society for International Cooperation) and Southeast Asian Fisheries Development Center (SEAFDEC). He advised the countries to directly discuss with these organizations possible opportunities for partnership.
  - Mr. Yudiarso informed the body that the Regional Secretariat is "currently in the process of developing partnership mechanisms" that will help facilitate the engagement of new CTI-CFF partners.
  - Indonesia (Mr. Johannes Subijanto) and Malaysia (Mr. Abdul Rahman) noted that in addition to partner support, the CCA TWG should also look at mobilizing country support.
  - O Mr. Abdul Rahman said the CCA TWG would appreciate help from the Regional Secretariat in seeking short-term funding from WWF to support their operation until end-2013 and "in looking for new partners for next year." He reminded the body that new partnerships need to be endorsed by the Senior Officials Meeting (SOM) and approved by the Ministerial Meeting (MM) before they can take effect, and suggested that, should a new partner come on board before the next SOM/MM, funding could be coursed through existing CTI-CFF partners, such as WWF, The Nature Conservancy and Conservation International.
  - The Chair suggested that the proposal for sustaining the CCA TWG should:
    - Recognize USCTI support and explore the possibility of continuing such support.
    - Include recommendation to continue the CCA TWG's relationship with the Resource Team to ensure that "we will continue to have resource persons within our network who have been involved in our work from the outset."
    - Note the Regional Secretariat's plan to employ a coordinator for each of the CTI-CFF thematic TWG who can help sustain CCA TWG activities.
  - Mr. Abdul Rahman noted that the operational fund of the Regional Secretariat can also be a possible source of funding for CCA-TWG operations and expressed hope that the countries will ratify soon the agreement on the

establishment of the CTI-CFF Regional Secretariat "so all the countries can start contributing to the operation of the Regional Secretariat, including the CCA TWG."

• **CCA regional coordination.** This item was taken up as part of the review of the CCA TWG TOR (see below).

#### e. Review of CCA TWG TOR,

The body reviewed and revised a draft TOR for the CCA TWG. The revised TOR, as adopted, is appended here as Annex 3-4 (A3-4).

- **Election of Chair and Vice-Chair** The body agreed that:
  - The current Chair (Indonesia) and Vice-Chair (Solomon Islands) will retain their positions until December 2013.
  - After December 2013 and confirmation by SOM9, Solomon Islands will serve a one-year term as Chair, and either Malaysia or the Philippines will serve a similar term as Vice-Chair. Every year thereafter, the Vice-Chair will take over as Chair and a new Vice-Chair will be elected.
  - Above-named countries will confirm acceptance of their election after consultation with their respective NCCs/home agencies.
- Meeting venue In consideration of the budget planning cycles of the individual countries, the body agreed that the venue of annual TWG meetings should be decided two years in advance.

#### f. Collaboration with other CTI-CFF TWGs

- The body noted the Regional Secretariat's plan to designate a regional coordinator for each of the CTI thematic TWGs.
- Mr. Yudiarso suggested that, in the meantime, the CCA TWG should designate a focal point that will coordinate with the Regional Secretariat.
- The body agreed that the Chair or Vice-Chair will communicate with the other TWG chairs and vice-chairs.

#### g. Collaboration with other regional organizations

(e.g. Secretariat for the Pacific Community [SPC], Secretariat of the Pacific Regional Environment Programme [SPREP], etc.).

- Mr. Kauhiona said SPC and SPREP have indicated interest in collaborating with the CTI-CFF, and Timor-Leste (Mr. Rui Pinto) noted that collaboration between SPC/SPREP and individual CT countries – in particular, PNG, Solomon Islands and Timor-Leste -- is already happening at the field level. If the intention is to formalize such collaboration at the CTI-CFF regional level, the countries will have to decide the mechanism.
- The body agreed to pursue collaboration as appropriate. The Chair said SPC (and possibly SPREP) could be invited to the next CCA TWG meeting to discuss potential cooperation with CTI-CFF.

 Noting that regional partnerships need to be approved by the SOM, Mr. Abdul Rahman suggested that the CCA TWG should submit to SOM9 its recommendation on collaboration with SPC and/or SPREP "so the SOM can decide."

# h. Consensus statement defining the CTI-CFF position on CCA that the CT6 can take to future international forums.

The body agreed that the Philippines (Mr. Yu) and Timor-Leste (Mr. Pinto) will work on a draft joint statement that can be endorsed by the CTI-CFF Council of Ministers to the UN Climate Conference, possibly in 2014. Solomon Islands proposed holding a CTI-CFF sidebar event at the same conference.

#### i. Other Matters

• **Distribution of LEAP Guide.** The Chair/Vice Chair will send out an email to all the countries confirming availability of the LEAP Guide and requesting each country to indicate the number of copies they require. (Mr. Jatulan will draft and distribute email, and facilitate the distribution of *LEAP Guide*.)

Adjournment. There being no other business, the meeting was adjourned at 5:38pm.

### **CTI CCA Roadmap**

#### **Contents**

EXECUTIVE SUMMARY	29
INTRODUCTION	29
SUMMARY STATUS - 2013	30
CTI Region-wide Early Action Plan Implementation	30
Indicator 4.1.1: Number of regional agreements/frameworks/strategies/plans (e.g. REAP)  developed	
Indicator 4.1.2: Number of national policies (including national CCA plans and frameworks), laws and regulations on climate change adaptation proposed and adopted	
local governance (plans and actions)	31
CCA ROADMAP	32
APPENDIX A: STATUS OF NATIONAL ACTIONS - 2013	53
APPENDIX B: STATUS OF LOCAL IMPLEMENTATION – 2013	56

### **EXECUTIVE SUMMARY**

- Coral Triangle countries have made significant progress implemented regional plans and targets.
- Priority actions were defined at regional, national, and local levels
- The maintenance of the CCA TWG is considered a priority regional need
- Coral Triangle countries committed to provide information on climate impacts and adaptation in the Coral Triangle region to the next IPCC report by identifying and engaging marine scientists from the region

### INTRODUCTION

The Coral Triangle Initiative for Coral Reefs, Fisheries, and Food Security (CTI-CFF) Climate Change

Adaptation (CCA) Roadmap establishes regional priorities of the Coral Triangle countries for the years 2013 through 2019. These priorities were established after taking stock of regional, national, and local actions implemented since the establishment of the CTI. The status of adaptation actions being planned and implemented is

#### Goal 4: Climate change adaptation measures achieved

Target 1: Region-wide Early Action Plan (REAP) for Climate Change Adaption for the nearshore marine and coastal environment and small islands ecosystems developed and implemented

Target 2: Networked National Centers of Excellence on Climate Change Adaptation for marine and coastal environments are established and in full operation.

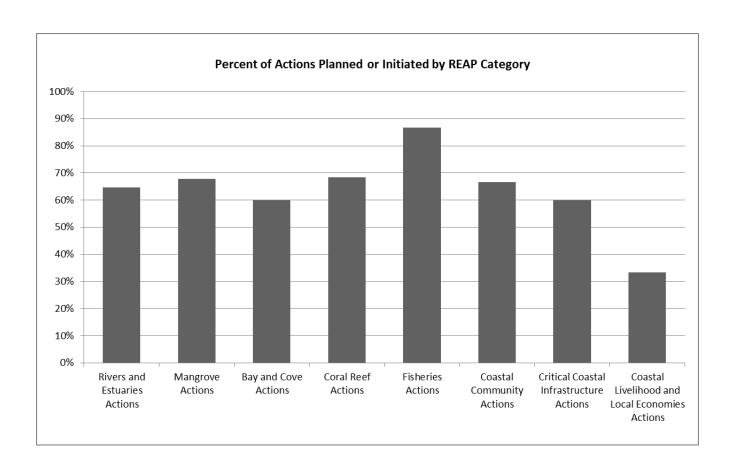
reported against, Goal 4, "Climate Change Adaptation Measures Achieved" of the Regional Plan of Action (CTI-CFF 2009) and the Region-wide Early Action Plan for Climate Change Adaptation in Nearshore Coastal and Marine Environment and Coastal Communities (REAP) (CTI CFF 2011).

Delegations from each member country of CTI-CFF met in Dili, Timor-Leste on May 29 to 31, 2013 for the 3<sup>rd</sup> Regional Exchange on CCA. Each delegation reported on progress made and established targets for indicators included in the CTI Monitoring and Evaluation System.

### **SUMMARY STATUS - 2013**

#### CTI REGION-WIDE EARLY ACTION PLAN IMPLEMENTATION

Coral Triangle countries are planning and implementing most of the 73 adaptation actions identified in the REAP.



# INDICATOR 4.1.1: NUMBER OF REGIONAL AGREEMENTS/FRAMEWORKS/STRATEGIES/PLANS (E.G. REAP) DEVELOPED.

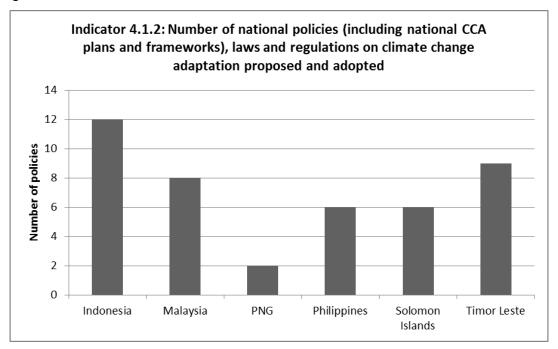
Regional agreements, frameworks, and plans have been adopted by all Coral Triangle countries.

Year	Regional Policy
2011	Communique on impacts of climate change on marine ecosystems for UNFCC

2012	Region-wide Early Action Plan on Climate Change Adaptation (REAP)
2013	Local Early Action Planning (LEAP) Guide

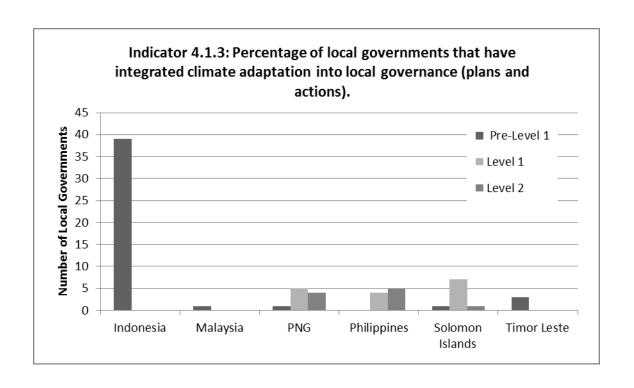
# INDICATOR 4.1.2: NUMBER OF NATIONAL POLICIES (INCLUDING NATIONAL CCA PLANS AND FRAMEWORKS), LAWS AND REGULATIONS ON CLIMATE CHANGE ADAPTATION PROPOSED AND ADOPTED.

National policy framework supporting CCA have been proposed and adopted by all Coral Triangle countries. Appendix A provides a list of climate change related national policies, plans, and strategies.



Indicator 4.1.3: Percentage of local governments that have integrated climate adaptation into local governance (plans and actions)

Coral Triangle countries are working to build the capacity of local governments in CCA.



## **CCA ROADMAP**

The CCA Roadmap establishes priorities at regional and national levels to achieve targets set for CTI indicators. In addition, cross-cutting activities are identified as priorities to support implementation.

CORAL TRIANGLE INITIATIVE ON CORAL REEFS, FISHERIES AND FOOD SECURITY  REGIONAL		Catalytic Events/Opportunities	Roadblocks/ Challenges	Support Needed
Year	Indicator 4.1.1: Number of reg REAP) developed 2015 Target (RPOA): 2	gional agreements/frameworks/strategies/plans (e.g.		
2013 (pending completion)	1. Develop CCA Roadmap a. Complete draft b. CCA TWG review c. NCC review d. Regional priority workshop e. SOM/MM endorsement	REX Exchanges  SOM/MM Endorsement  CCA TWG Meetings	Difficult to convene 6 countries  Communication technology	CCA TWG Co-Chairs championing REAP  US CTI Support of REX, CCA TWG Meetings

CORAL TRIANGLE INITIATIVE ON CORAL REFS, FISHERIS AND FOOD SECURITY  REGIONAL		Catalytic Events/Opportunities	Roadblocks/ Challenges	Support Needed
2014	2. Develop regional guidelines and baseline data gathering for damage/loss accounting (e.g. from coral bleaching, typhoons) of marine ecosystems (MPAand fisheries) to access recovery funds  a. Compile and review existing guidelines and baseline assessment and rehabilitation methodologies  Develop damage assessment and valuation monitoring methodologies  b. Develop draft and final regional guidelines  c. Assess feasibility of establishing a CT  Rehabilitation Fund (CTRF) (as part of CTI development fund)	Joint CCA, EAFM, and MPA TWG Workshop Financial Working Group	Logistics and scheduling	Funding, technical assistance from NOAA
Year	·	date every two years)		
2013	Acquire Global Mangrove     Information System     (GLOMIS) data from     International Society for     Mangrove Ecosystems	Work with WorldFish CT Atlas to address this indicator		
Year	4.2.1 A national institution within CT6 designated and networked to address climate change adaptation coordinated with national government support			
2015	Establish national institutions to address climate change adaptation	Regional Secretariat can help link institutions through on-line systems and with the CCA TWG	Each country to determine institutions in the network	Web-based support
	Organize periodic     networking events on-line     and through conferences to     share scientific advances     and best practices	Use existing regional events to convene the Centers of Excellence		Funding is needed to support networking
Year	Other/Cross-cutting Regional A	Activities		

\_

 $<sup>^{1}</sup>$  Network is a regional level grouping and interaction of CCA Centers of Excellence established by each country.

	ORAL TRIANGLE NITIATIVE CORAL REEFS, FISHERIES AND FOOD SECURITY  1. Provide information on climate impacts and adaptation in the Coral Triangle region to the next IPCC report	Catalytic Events/Opportunities  Nominate marine scientists from the region working on CTI to the IPCC Regional State of the	Roadblocks/ Challenges  Lack of information in the IPCC report Check the	Support Needed Technical support
	·	Coral Triangle Report Publish articles on climate impacts and adaptation in the CT	schedule of IPCC report and nomination schedule	
2013	2. Maintain regional information exchange and operation of CCA TWG a. Establish and appoint a regional CCA Coordinator to support CCA TWG as part of Regional Secretariat b. Conduct annual meeting/regional exchange c. Knowledge management for CCA: Share and continue to develop regional capacity to conduct vulnerability assessment using a variety of available methodologies and tools d. Post all VA methodologies and other tools for CCA used in the CT on CTI website, use filtering system/description to tag how tools are used		Approval for position Additional positions will add operational costs/additional costs to countries Lack of agreed mechanism Many different VA methodologies Would be difficult to have one methodology	TA and Funding Support
	3. Transboundary Integration Site: TI-CFF area to response climate change impact (such as SLR) → such as: climate-related Early Warning System Development (bleaching?); thematic integration in seascapes	Regional priority workshop  Respond to long term impact of climate change	Mutually agreement amongst CT6 countries	TA and Funding

CORAL TRIANGLE INITIATIVE ON CORAL REFS, FISHERIES AND FOOD SECURITY  REGIONAL		Catalytic	Roadblocks/	Support
		Events/Opportunities	Challenges	Needed
	Access CCA Marketplace for project funding	WWF		



# Catalytic Events/Opportunities

#### Roadblocks/ Challenges

### **Support Needed**

INDONESIA		SIA	Events/Opportunities	Challenges	
Year	Indicator 4.1.2: Number of national policies (including national CCA plans, ar frameworks), laws and regulations on climate change adaptation proposed 2015 Target: 5 2017 Target: 4 Status of 2012: 10				•
2015	1.	Government regulation concerning climate change (Ministry of Environment)	Stakeholder meeting in 2013 (including interdep meetings)  Series of discussions in 2014	Acceptance from other ministries Authority and clear roles and responsibilities between different levels of government	Lessoned Learning from other countries experiences with similar processes A good independent and neutral facilitator to support the process
2014	2.	Vulnerability assessment guidelines for local government	National action plan adopted  – will provide the basis to set up the need for local level action	Lots of different methodologies – how to come up with one agreed way of doing it? Availability of climate data to those who need it Experts to facilitate the assessments. To develop a manual that is easily understood by a wide audience	Technical assistance for formulating the easily understandable guidelines and facilitating assessment processes. Help for strengthening systems and processes so that there is more sharing between government departments
2014	3.	Revision of law on coastal and small island management	Public consultation covering NGO opponents	Inter-sectoral acceptance	
2013	4.	Ministerial regulation on coastal and small island reclamation permits	Will be finished next month (according to the minister)		
2013	5.	Ministerial decree revision on coastal and small island planning	Public consultation	Agreement between Ministry of marine affairs and ministry home affairs	Technical assistance on coastal and marine planning
2013	6.	National Action plan on climate change adaptation	COP 19 - Poland		

IND	ONESIA	Catalytic Events/Opportunities	Roadblocks/ Challenges	Support Needed
2014	7. Government regulation on Strategic environmental assessment	Presidential election (has to be completed before this date)	Acceptance from other ministries	Technical assistance for methodologies for development a strategic assessment
2014	8. Government regulation on environmental protection and management planning	Same as above	Acceptance from other ministries	Technical assistance to define eco- regions
2013	9. Revision on government regulation on national spatial planning	Public consultation under national coordination board on spatial planning	Acceptance from district level government because of permit issuance	Technical assistance with academic / conceptual papers to support the process – particularly from the marine issues.
Year	into local governance 2015 Target: addition 5%	onal 10% at district level + on ince 326 districts with coasts	ne province 2017	Target: additional
2013- 2016	NTT proposed new province – (KLH – 3 districts)	Adoption of the National Action Plan for Climate change adaptation  CTI national plan of Action — legalized	How to effective engage with local stakeholders	Local partners to help facilitate the process
2014- 2019	Core map CTI project implementation starting in 2014?	Launching in 2014	Administrative processes still need to be completed – for ADB Loan issues	
2011- 2014	3. Implementation of Resilience Coastal Village development project (28 new districts)	Opening project in new villages in 2014  Adaptation Ministerial strategic plan 2014-2019	Sustainability  Politic will/dynamics	Project evaluation to prove the effectiveness of the project
2013- 2017	4. New ADB project – CTI-SEA (1 new district)			
2013 - 2016	5. Eco climate village	Pilot project starts	Funding	Lobbying and support for engaging with the parliament or explore other funding sourcing

IND	ON	ESIA	Catalytic Events/Opportunities	Roadblocks/ Challenges	Support Needed
2015- 2018	6.	ATSEA – Phase 2 (number of new districts not yet defined)	Funding proposal completed	Not yet funded	Resource Mobilization or fundraising
2013 - 2014	7.	Small Grants from ICCTF (Indonesia climate change trust fund)	Steering Committee (SC) Meeting	Approval by SC	



### **MALAYSIA**

# Catalytic Roadblocks/ Events/Opportunities Challenges

#### ocks/ nges Su

## **Support Needed**

	Indicator 4.1.2: Number	of national policies (incl	uding national CCA	plans, strategies, and
Year	frameworks), laws and r	egulations on climate cha	ange adaptation pi	roposed and adopted.
	2013 Status: 7 2	015 Target: 1	<b>2019 Target</b> :	
2014	National Plan of     Action on Climate     Change Impacts for     Fisheries	Meetings with stakeholders and local governments  Workshop on CCA for Fisheries	Top management approval (Dept of Fisheries)	Training/outreach on importance of the plan – training/curiculum/modules (collaboration with EAFM TWG – use of the Essential EAFM and EAFM for Executives course)
		Seminar		Promotion in media for the policy/plan
				Funding to develop CCA policy for Fisheries
Year	Indicator 4.1.3: Percentage of local governments that have integrated climate adaptation into local governance plans and actions. [Suggested Unit: Coastal State; Number of Coastal States: 14]  2013 Status: 14 State at Pre-Level 1  2015 Target: 10 States at Level 1; 4 States at Level			
	2 <u>2019</u>	Target: 6 States at Leve	l 1 ;6 States at Lev	el 2; 2 States at Level 3
2013	Define Benchmarks     for Malaysia and     assess the 14 coastal     states to get     baseline levels	States integrating the national policies into local plans  Assessments and delivery of results of climate change impacts to the coastal states	Have national policies but will coastal states adopt the policies?  Lack of understanding of the impacts at the local level	Funding to do the assessments  Expertise
			Potential lack of local support to implement	
	Coastal states     achieving Level 2     and 3 Benchmarks	Awareness and Outreach Program	Political issues and will	Training for the committee at the State Level (decision-makers at the State level)

MA	LAYSIA	Catalytic Events/Opportunities	Roadblocks/ Challenges	Support Needed
	(application of the CCA tool kits)	Set up a State Level Committee for decision- making	Lack of coordination and support between State and Local level	so they understand the need for CCA  Funding for logistics and meetings
Other	·/Cross-cutting Activities	Review the ongoing research findings and models to inform stakeholders		Ministrial level involvement and commitment
	1. Integrating CCA and environmental awareness into the curriculum - CCA training modules into undergrad (CTI can be used as example)	Identify and train influential spokesperson (actors, journalists, etc.) to assist in outreach	Convince them to volunteer	



PAP	UA NEW GUINEA	Catalytic Events/Opportunities	Roadblocks/ Challenges	Support Needed
Year	Indicator 4.1.2: Number of national frameworks), laws and regulation	•	•	•
2014	2015 Target: 5  2017  1. Develop the National Climate Change Compatible Development Policy  a. Develop NCCDP  b. Review of NCCDP  c. Consultation  workshop  d. NEC Endorsement	Provincial stakeholder consultations  3 <sup>rd</sup> Parliament sitting	Lack of funding support  Cooperation between stakeholder  Lack of political	Funding  Facilitation
2013	2. Develop National Protected Areas System Policy a. Develop NPAS b. Review of NPAS c. Consultation workshop d. NEC Endorsement	World Environment Day	none	Financial support for the process
2014?	3. Develop Provincial Climate Change Implementation Strategy (National Fisheries Authority) a. Develop PCCIS b. Review of PCCIS c. Consultation workshop d. NEC Endorsement	EBFM technical working group  NCC meeting  Expert regional exchanges between CT6 countries	Political will  Cooperation between stakeholders  Transport and communications between provinces	Ministerial briefings  Building communication capacity within provinces
2015?	Review Health Sector Plan for food security and livelihood diversification	Health symposium  Stakeholder consultation  Technical working group	Lack of new information  Interagency linkages	Access to technical reports  Strengthen collaboration through regular meetings and

PAP	UA NEW GUINEA	Catalytic Events/Opportunities	Roadblocks/ Challenges	Support Needed
		NCC		exchanges
2015	5. Develop MARSH USAID  National Strategy  a. Project formulation	Stakeholder consultation with selected pilot sites	Stakeholder facilitation	Funding, capacity and technical advice
		Technical working group exchange	Improved social networks	
Year	Indicator 4.1.3: Percentage of lo into local governance (plans and 2015 Target: 35% 2017	_		te adaptation
2017	Provincial Development     Strategy	National census Provincial LLG elections	Logistics Funding Knowledge transfer Alignment between NGOs and provincial government	Improve logistical planning Working groups/meetings More dialog between NGO community and government officials
2017	2. District Support Implementation Plan	Provincial LLG elections  National census	Logistics Funding Knowledge transfer	Improve logistical planning Working groups/meetings



******		Catalytic Events/Opportunities	Roadblocks/ Challenges	Support Needed
PHILIPPINES		Lvents/Opportunities	Chanenges	Needed
Year	Indicator 4.1.2: Number of nation frameworks), laws and regulation	•	•	
	2015 Target: 2 2017 Target:			
2013	Complete the update of the     National Biodiversity Strategic     Action Plan			
2013	Adopt National Wetlands     Action Plan through EO     (DENR/PAWB)			
Year	<b>Indicator 4.1.3:</b> Percentage of coadaptation into local governance	~	at have integrate	ed climate
	<b>2015</b> Target:5% <b>2017</b> Target:20%			
2013	Conduct baseline survey of status of climate adaptation progress of coastal municipalities	CCA TWG meeting with LMP and DILG LMP General Assembly	Non-compliant LGUs	Mandate from DILG to adopt CCA benchmarks and complete survey
2013	Identify target municipalities from baseline survey		Non- responsive	DILG tally the survey
2014 - 2017	3. Conduct training of trainors on climate adaptation planning process and CCA benchmarks for target municipalities			Funding and UP MSI technical support
2014 - 2017	Monitor and evaluate CCA implementation through benchmarks			DILG to collect data
Year	Other/Cross-cutting Activities			
2013 (national)	Adopt methodologies to monitor climate change impacts and CCA on marine sector	Philippine Association of Marine Sciences (Oct 2013)	Verification and compilation of best practices	Need leadership to facilitate



SOLO	MON ISLANDS			
Year	Indicator 4.1.2: Number of nation frameworks), laws and regulation 2015 Target: 3 2017			-
2015	1. By 2015, 3 National Policies related to Climate Change completed - National Climate Change Policy (NCCP), National Adaptation Plan of Action (NAPA), Second National Communication under UNFCCC (SNC).	UNFCCC COP 19 Nov/Dec 2013 2014 Elections	Political Will  More data required for development of SNC.	Support to collate and analyse existing information for use in policy development.
		Embed in Medium Term Development Strategy (MTDS), currently under review.	Limited skills available in government regarding	Short term - consultant to help with SNC.
		Regional Fisheries Forum in July 2013.	mitigation and greenhouse gas inventory.	Long term - government training in climate mitigation and adaptation
2015	2. By 2015, 5 National Policies related to Climate Change completed - National Climate Change Policy (NCCP), National Adaptation Plan of Action (NAPA), Second National Communication under UNFCCC (SNC), Joint National Action Plan (JNAP) and National Adaptation	Embed in Medium Term Development Strategy (MTDS), currently under review.	Political Will  More data required for development of JNAP and NAP.	Support to collate and analyse existing information, and identify data gaps, for use in policy development.
	Program (NAP).		Resources for consultation and collaboration across various levels of government and community	Generating new data to fill gaps.  Funding for national scale community
Year	Indicator 4.1.3: Percentage of lo adaptation into local governance	•	al) that have inte	consultations. grated climate

Catalytic

**Events/Opportunities** 

Roadblocks/

Challenges

Support

Needed



# **SOLOMON ISLANDS**

Events/Opportunities Challenges Needed
--

	-	7 Target: 100%		
2013	1. By 2013, climate adaptations integrated into Provincial plans for 3 Provinces (Mailata, Choiseul, Temotu)  Output  Description:	Premier's conference in June, Gizo.  Provincial fisheries ordinance under development for Mailata, provides opportunity to integrate climate adaptation.	Not yet designated and skilled team at National level to lead the process.  Provincial level capacity and mandate to engage in the process at local scale and implement agreed actions.	Team at National Level needs to be established to lead the process.  National and provincial level skills developed in vulnerability assessment, adaptation planning and prioritising actions (eg. use of LEAP-VA tool, use of GIS
			Level of activity underway in provinces to work in partnership with.	mapping and data layers).  Provincial level skills development in activity implementation.
Other/0	Cross-cutting Activities			
	Strengthen donor coordination through the National Climate Change Working Group (led by MDPAC).		Systems for managing information (eg. database)  Human resource capacity within the government to guide the process  (eg. asking NGOs and	Personnel for MDPAC and MECDM

SOLO	MON ISLANDS	Catalytic Events/Opportunities	Roadblocks/ Challenges	Support Needed
			donors to provide/update information)	

TIMOR-	LESTE	Catalytic Events/Opportunitie s	Roadblocks/ Challenges	Support Needed
Year		ber of national policies (in s and regulations on clima		
	2015 Target:	2017 Target:		
2012 (completed )	Department of     Climate Change     established	Still in the process of putting their action plan together	Human resources	Skill building in qualitative and quantitative assessment
(completed	Integrated CCA into school curriculum		Material to support the curriculum – books, computers, teaching staff	Funding, teacher training, purchasing of material and equipment
2010 (completed )	3. NAPA Preparation Document		N/A	
2011-2013 (completed )	4. CCAconsideration s integrated into Timor-Leste's Strategic Development Plan (2011-2030)		Human resources to implement strategy	Capacity building, technical assistance
2012 (completed	5. NBSAP: National Biodiversity Policy		N/A	



*		Catalytic Events/Opportunitie s	Roadblocks/ Challenges	Support Needed
TIMOR-	LESTE			
2012 (completed ) 2012	Integrated some     other activities     into a rural     development     plan (CTSP)      Rapid Marine     Assessment			
(completed	Program (RAP) cover corals and coral reef fish and possible impacts of CC to distributions and abundance;			
2013 (completed )	8. Ecosystem-Based Climate ChangetoolLEAP Manual (CTSP)			
2010 (completed )	9. NPOA		Funding Agencies that had promised to deliver programs did not deliver or have delivered a program different from the original discussions due to time constraints;	From funding agencies that came later, there is a need to facilitate an NCC meeting to review;  CTSP facilitated a stocktackingmeeting with could be the precursor for this meeting;
2010 (completed )	10. Analysis of relevant law and policy and development recommendation s to improve policy coherence and integration of climate change and national development and food security strategies		Limited legal council  – need access to people trained in environmental and climate law	Need to adjust timeframe  Technical assistance  Human resources
2011 (completed )	11. By Q2 2011 the development of an institutional and legal framework for	In the stage of promoting the NAPA document	Limited human resources for implementation; New Government	Funding

TIMOR-	LESTE  marine and coastal climate	Catalytic Events/Opportunitie s	Roadblocks/ Challenges  structures require new implementation	Support Needed	
	change adaptation( including a NAPA (2010) and actions as part of a UNFCCC)		agreements;		
Year	adaptation into local  8 studies in coastal Zu conducted at the Zuc of the 13 districts. At had some LEAPs or of	centage of local governments that have integrated climate all governance plans and actions.  Zucos represent 11.2% of villages in TL. These studies have been co level (local council level). There are several local councils in each at a district level these studies represent that 46% of districts have other adaptation studies conducted.  The data on climate events, challenges, and support can be found in including local knowledge)			
2010	1. Tutuala (Lautem district) LEAP CTSP	Prolonged droughts	decreased access to fresh water	Local plans need to be communicated to central government so that central governmet can allocate funds. If this isn't done, then funds are allocated elsewhere.  A campaign on rain water harvest and alternatives for water capture is needed – climate projections indicate greater rainfall in the wet (La Nina cycle) provides opportunity for greater water storage during this	

TIMOR-LESTE		Catalytic Events/Opportunitie s	Roadblocks/ Challenges	Support Needed
				season.  Support with general water management  * Rainfall predictions aren't as solid as temperature projections (PCCSP, Australian Federal Government)
2010	2. Lore 1 (Lautem district) LEAP CTSP	King tides more frequent	Tides inundate fuel wood. This leads to deforestation  Inundation also causes  infrastructure destruction and damage to households in coastal regions	Support needed for local communities to effectively communcate funding needs to central government (as above)  Support needed to train local communities in reforestation methods
2010	3. Com (Lautem) LEAP CTSP	Prolonged droughts	decreased access to fresh water (see general comments on this impact from Tutuala)	Three alternative sites for water collection have been identified – however they need to be assessed to ensure the ability to accommodate extreme changes in water levels  Support needed to

<b>&gt;</b>		Catalytic Events/Opportunitie s	Roadblocks/ Challenges	Support Needed
TIMOR-	-LESTE			
				survey sites and assess possible impacts based on projected data  Support needed to build a tank for water containment  Support for general
				water management
2012	4. Ulmera (Liquisa) Conducted a Vulnerability RA – 6 sites  Laclo, Laga, Ulmera further full RA	Mangrove degredation  Traditonal salt production is effected		
	5. Laclo (Manatutu)			
	6. Laga (Baucau District)			
	7. Vila (prospective site – Atauro, Dili)			
	8. Batugada (prospective site - Bobonaro District)			
2012	9. Balibo – sub district			
2012	10. Atauro: sub district All viillages were assessed by WFC through a Climate Change Vulnerability Assessment			
Year	There is no central re	ve members (institutions a gistry for organizations wo owing is a list of the main o	orking across climate	adaptation in



Catalytic Events/Opportunitie s	Roadblocks/ Challenges	Support Needed
---------------------------------------	---------------------------	-------------------

	-	l , climate adaptation initia	atives – or alternativel	y seen as relevant
	for involvement in future projects.			
	2015 Target:	2017 Target	:	
	Name of organisation	Contacts	Туре	
	2. Oxfam Australia		International NGO	
	3. RAI	Rui Pinto	Private Company	
	4. University of Timor-Leste		State University	
	5. CRS		International NGO	
	6. Care International		International	
	7. Lao Hamutuk	Charles Scheiner	National	
	8. HalaRai	Paul	National	
	9. Santalum	Adalberto	National	
	10. Haburas	VirgilioGuterres	National	
	11. Local groups in each district to be announced			
Year	Other/Cross-cutting Ac	tivities		
	1. Ministry of Health			
	Ministry of     Agriculture and     Fisheries			
	3. Ministry of Tourism			
	4. Ministry of Social Solidarity			
	5. Ministry of Public Works	ADB Infrastructure Program (Roadworks)	Regional Program (?), problems with communication between this ministry and the new ministry (Commerce, Industry and	Creation of interministerial discussions to overview program of works and ensure that data compiled can be shared across Government

TIMOR	-LESTE	Catalytic Events/Opportunitie s	Roadblocks/ Challenges	Support Needed
			Environment)	agencies (EIAs, etc)
	6. Ministry of Commerce Industry and the Environment	Pacific Climate Change Science Program (Australian Federal Government);  CliDEDatabase for Timor- Leste, a database with Climate data for Timor- Leste with Historical data 1964 until now	Lack of interagency discussions/platform s for sharing data; Data management Knowledge management	Helping new Directorates, Ministries and Government Agencies make sense of new roles and responsibilities and how different agency plans complement each other;
2012	7. Coastal Habitat Survey [Com- Liavai] (ATSEA)	ATSEA Project	Data has still to be shared with Government agency	To ensure that the data gets to Timor Leste  Support in interpreting the data;  Support in communicating the results effectively and include them into management recommendations;
2012	8. NOAA Autonomous Reef Monitoring Systems installed, thermometer;	13 ARMS and CAUs installed in 2012	Lack of divers to install the gear; Lack of Government funds to cover field work expenditures for Government technical staff	Diving refresher courses;  Ensure that enough funds are allocated to this G2G partnership so as to ensure that Government staff field expenses are budgeted for
2012	9. LEAP in Com (CTSP); CCA Program (Oxfam, Care and Caritas; consortium + local NGOs)			

TIMOR-LESTE	Catalytic Events/Opportunitie s	Roadblocks/ Challenges	Support Needed
10. River Catchments and Marine Productivity in Timor Leste: Caraulun (and Laclo) Catchment(s); South and North Coasts (ATSEF)	5. ATSEF	6. Limited reach of the report	7. Follow up studies on productivity of southcoast as this study was inconclusive, and generated more questions than answers;
11. EU Global Climate Change Alliance Project USP and Secretariat for the Environment	Focuses on 3 key result areas:  Capacity building  Community engagement and adaptive actions  Applied research		

APPENDIX A: STATUS OF NATIONAL ACTIONS - 2013

# Indicator 4.1.2: Number of national policies (including national CCA plans and frameworks), laws and regulations on climate change adaptation proposed and adopted.

INDONESIA		
Title	Agency	Significance to Climate Change Adaptation
Act No. 17 of 2007 concerning Long-term Development Plan 2005-2025	Ministry of National Development Planning/National Development Planning Agency (BAPPENAS)	Mainstreaming CCA into development planning process
Act No.31/2009 concerning Meteorology, Climatology Geophysic	Meteorology, Climatology Geophysic Agency (BMKG)	Climate data monitoring
Act 32/2009 regarding Environmental protection and management	Ministry of Environment (MOA)	Requires national and local government to consider climate change impacts in formulating policy/program, Environmental protection and management plan

INDONESIA				
Title	Agency	Significance to Climate Change Adaptation		
Act Number 27/2007 on Coastal and Small Islands Management	Ministry of Marine Affairs and Fisheries (MOFAF)	Provide guidance in managing coastal and small islands		
Presidential Regulation 46/2008 concerning DNPI	National Council for Climate Change (DNPI)	Establishment of new institution for climate services		
National Action Plan for Climate Change Adaptation	BAPPENAS, MOA, DNPI	Provide direction for mainstreaming of issues CCA into national development process		
Indonesia Climate Change Trust Fund	BAPPENAS	Establishment of new instition for financing climate change activities		
Act No. 26 tahun 2007regarding national spatial planning	Ministry of Public Works			
Presidential Decree Perpres No. 73 tahun 2013 regarding National Strategy of Mangrove Ecosystem Management Strategy Nasional	Ministry of Forest, MOMAF			
Presidential Decree No. 121/2012 regarding coastal and small islands rehabilitation	MOMAF			
Presidential Decree No. 64/2010 regarding Disaster Mitigation for coastal and Small Islands	MOMAF			
Directorate General Decree of Marine, Coastal and Small Islands Nomor 44/KP3K/XII/2008 regarding Guideline for Disaster Resilience House in Coastal Area	MOMAF			

MALAYSIA				
Title	Agency	Significance to Climate Change Adaptation		
National Policy on Climate Change	Ministry of Natural Resources and Environment	Provides information and guidance on CCA to public and government		
Strategy and Action Plan on Climate Change Impacts on Fisheries in Malaysia (2011- 2020) National Coastal Zone Physical Plan 2010	Department of Fisheries Malaysia  Department of Town and	Provides information and guidance on CCA to public and government  Serve as a guide for spatial		
<u> </u>	Country Planning	planning of the coastl zone		
National Green Technology Policy  National Roadmap to Reduce the Emission Intensity of GDP				
National Green Technology Roadmap  Green Township and Green Buildings				

MALAYSIA				
Title	Agency	Significance to Climate Change Adaptation		
Initiatives				
Waste Management Initiatives				

PAPUA NEW GUINEA			
Title	Agency	Significance to Climate Change Adaptation	
National Climate Compatible Development Policy	OCCD	National Plan that captures CCA activities	
Vision 2050	GoPNG (All departments through the different goals)	Guiding document to implementation	
National Protected Area System	Department of Environment and Conservation	Support CCA on promoting MPA	

PHILIPPINES		
Title	Agency	Significance to Climate Change Adaptation
REPUBLIC ACT NO. 9729- Philippine Climate Change Act	Climate Change Commission	Ensure the mainstreaming of climate change, in synergy with disaster risk reduction, into the national, sectoral and local development plans and programs
REPUBLIC ACT NO. 10174- People's Survival Fund	Climate Change Commission	Establishing the people's survival fund to provide long-term finance streams to enable the government to effectively address the problem of Climate Change
National Green Program (EO 26)		Provisions for mangrove replanting
Medium Term Development Plan		
National Climate Change Action Plan		
National Strategic Framework on Climate Change		

SOLOMON ISLANDS		
Title	Agency	Significance to Climate Change Adaptation
SI National CC Policy	MECDM - CCD	national framework
UN-REDD Preparedness Plan	MECDM - CCD	Forest protection form from logging and degradation - ridge to reef plans
Proposed - National Mangrove Management Plan	MECDM /MFMR and Ministry of Forestry	mangrove sustainable use and management for country
EAFM Policy	MECDM/MFMR	integrated planning to include CCA

SOLOMON ISLANDS		
Title	Agency	Significance to Climate Change Adaptation
NAPA	MECDM -CCD	prioritised sectors for CCA
J-NAP	MECDM - CCD/NDMO	risk reduction

Title	Agency	Significance to Climate Change
		Adaptation
National Adaptation Programme of Action (NAPA)	Multi-agency implementation coordinated by National Directorate for International Environmental Affairs and Climate Change	NAPA document in an important tool for the Government and development partners to address future climate risks and increase the resilience of the economy and livelihoods of the nation. The Government has already recognized its value in the Strategic Development Plan 2011-2030, in which it commits to meeting UNFCCC targets channelled nationally through the
Timor-Leste's Strategic Development Plan (2011-2030)		NAPA. Incorporates climate change considerations
NBSAP: National Biodiversity Policy		
CTI National Plan of Action (NPOA)		

Appendix B: Status of Local Implementation – 2013

# Indicator 4.1.3: Percentage of local governments that have integrated climate adaptation into local governance (plans and actions)

INDONESIA Total # of Coastal Local Governments:		
Name of Coastal Local Government	Type of Local Government	CCA Implementation Level
West Nusa Tenggara	Province	
South Sumatera	Province	
Malang Raya (Batu and Malang)	Municipality	
Riau Island	Province	
North Sumatera	Province	
Gorontalo	Province	
South Sulawesi	Province	
West Java	Province	
Tarakan	Municipality	
Semarang	Municipality	
Lampung	Municipality	

DKI Jakarta	Province	
22 Kabupaten (PDPT)	Municipality	
South East Sulawesi	Province	
East Nusa Tenggara	3 Kabupaten (Municipalities)	
Bali, Southeast Maluk, NTB, NTT (MPA Design)	Province	

MALAYSIA Total # of Coastal Local Governments:		
Name of Local Government	Type of Local Government	CCA Implementation Level
Sabah	State	Pre-Level 1

PAPUA NEW GUINEA Total # of Coastal Local Governments: 14		
Name of Local Government	Type of Local Government	CCA Implementation Level
East Sepik	Province	Level 1
Madang	Province	Pre-level 1
Morobe	Province	Level 1
Northern	Province	Level 1
West New Britain	Province, LLG	Level 2
Manus	Province, LLG	Level 2
New Ireland	Province	Level 2
Central	Province	Level 1
Western Province	Province	Level 1
Milne Bay Province	Province, LLG	Level 2

PHILIPPINES  Total Number of Coastal Local Governments:		
Name of Local Government	Type of Local Government	CCA Implementation Level
Batanes	Province	Level 1
San Vicente, Palawan	Municipality	Level 2
Bohol	Province	Level 1
Romblon	Province	Level 1
Eastern Samar	Province	Level 2
Camotes	Municipality	Level 2
Marikina Watershed	Multiple Political territories	Level 1
Surigao del Norte	Province	Level 3
Cagayan de Oro	Province	Level 2
Iligan	Province	Level 2
Notes: Philippines will report CCA implementation ofmunicipalities and cities. If municipalities are participating in Province-led CCA initiatives, these initiatives can be counted toward achieving the CCA benchmarks. Need current total of coastal municipalities and cities.		

SOLOMON ISLANDS Total Number of Coastal Local Governments: 9		
Name of Local Government	Type of Local Government	CCA Implementation Level
Choiseul Province	Province	Level 2
Western Province	Province	Level 1
Isabel Province	Province	Level 1
Central Islands Province	Province	Level 1
Malaita Province	Province	Level 1
Guadalcanal Province	Province	Level 1
Makira/Ulawa Province	Province	Level 1
Temotu Province	Province	Level 1
Rennell/Bellona Province	Province	Pre-Level 1

TIMOR-LESTE Total Number of Coastal Local Governments: 75		
Name of Local Government	Type of Local Government	CCA Implementation Level
Com	Zuco	Pre-Level 1
Tutuala	Zuco	Pre-Level 1
Lore I	Zuco	Pre-Level 1

#### A3-2. Indicators for Monitoring the CTI-CFF RPOA GOAL ON CCA

(as adopted by the CTI-CFF CCA TWG at their  $3^{rd}$  formal meeting in Dili, Timor-Leste on 31 May 2013)

#### **GOAL 4:** CLIMATE CHANGE ADAPTATION MEASURES ACHIEVED

**Target 4.1:** Region-wide early action plan for climate change adaptation for the near-shore marine and coastal environment developed and implemented

#### Indicator 4.1.1:

Number of regional agreements/frameworks/plans (e.g. REAP) developed

Unit of Measure: Number of regional agreements, frameworks, programs, plans

**Description:** Regional agreements, frameworks, and plans include the Region-wide Early Action Plan for Climate Change Adaptation (REAP-CCA), communiques, policy positions, regional programs and plans that have been adopted by two or more Coral Triangle countries.

Attributes for Indicator 4.1.1: Number of regional agreements		
Region	Coral Triangle	

Title	Title of regional agreement, framework, program or plan endorsed by the SOM	
Description	Description of regional agreement, framework, program or plan	
Endorsement Date	Date endorsed by the SOM	
Documentation	Electronic copy of document provided	
Source	Source/Provider for the data	
Validated	Yes   No   Unknown. If Yes, name of the person/organization validated the Level	
Notes	Additional notes/remarks	

#### CCA TWG decisions on Indicator 4.1.1 (31 May 2013):

- a. "Program" refers to the implementation of policies, framework or strategies that may result in new policy recommendations or implementation of specific activities at the local level.
- b. The timeline of each program should also be reported.
- c. The number of programs may decrease once a program is completed, so to avoid confusion, agreements, programs, frameworks and plans should be counted and reported separately.

#### Indicator 4.1.2:

Number of national policies (including national CCA plans and frameworks), laws and regulations on climate change adaptation proposed and adopted.

Unit of Measure: Number of national agreements, frameworks, plans

**Description:** National policies, frameworks, programs and plans including NAPAs, NPOAs and other similar plan documents that incorporate CCA.

0 * * · · · · · · · · · · · · · · · · ·			
Attributes for Indicator 4.1.2: Number of national policies			
Country*	Indonesia   Malaysia   Papua New Guinea   Philippines   Solomon Islands   Timor-Leste		
Title*	Title of national agreement, framework, program or plan endorsed by the SOM		
Description*	Description of national agreement, framework, program or plan		
Documentation	Electronic copy of document provided		
Source	Source/Provider for the data		
Validated	Yes   No   Unknown. If Yes, name of the person/organization validated the Level		
Notes	Additional notes/remarks		

#### Indicator 4.1.3:

Percentage of local governments<sup>2</sup> that have integrated climate adaptation into local governance (plans and actions)

**Unit of Measure:** Percentage of coastal local governments achieving CCA benchmarks for each Level

**Indicator Description:** The percentage is calculated by dividing the total number of coastal local governments achieving the CCA benchmarks (disaggregated by Level) and the total number of coastal local governments in a country. This will have to be graphically represented through a map maintained by the CT Atlas.

The CCA Benchmarking system is designed to support benchmarks included in the *REAP-CCA*. The tool is intended to by local government together with the community planning team to integrate climate adaptation in local governance. The benchmarks should be evaluated by the local team who is facilitating the process for your community or local government to incorporate climate change adaptation into local policies, plans, and programs. The benchmark can be used to assess current status, guide planning efforts, and monitor performance.

The baseline status of climate adaptation in a community can be assessed by reviewing the descriptions of benchmarks and determining which benchmark has been achieved and at what level. If you are unsure, review the description of that benchmark to gain a better understanding of what is involved. The benchmarks can also serve as a guide to planning next steps in adapting to climate change by determining which benchmarks have not been addressed. Finally, the benchmarks can be used to monitor implementation and compare progress against the baseline assessment.

Attributes for Indicator 4.1.3: Percentage of Local Governments Integrating CCA		
Country	Indonesia   Malaysia   Papua New Guinea   Philippines   Solomon Islands   Timor-Leste	
Total number of coastal	The total number of coastal local governments in a country most	
local governments relevant to planning and implementing adaptation actions such municipality, province, etc.		
Local Government	Official name of coastal local government	
Longitude	The coordinate of longitude of the local government	
Latitude	The coordinate of latitude of the local government	
Type of Local Government	The type of local government most relevant to planning and implementing adaptation actions such as municipality, province, etc.	
CCA Level Achieved* Level 1 Benchmarks   Level 2 Benchmarks   Level 3 Benchmarks		
<b>Documentation</b> Benchmark Checklist and Data Form submitted		
Source	Source/Provider for the data	
Validated	Yes   No   Unknown. If Yes, name of the person/organization validated the Level	
Notes	Additional notes/remarks	

#### CCA TWG decisions on Indicator 4.1.3 (31 May 2013):

a. Country reports should include the name and Lat-Long coordinates of the area of jurisdiction of each local government so these can be included in the CT Atlas and displayed

\_

<sup>&</sup>lt;sup>2</sup> Pertains to states for Malaysia, provinces for Solomon Islands, municipalities and cities for the Philippines, sucos (group of villages) for Timor Leste. provinces and districts for both PNG and Indonesia

on the CT map as polygons to show that implementation is happening and where it is happening, and to graphically illustrate implementation at a regional scale.

#### Local Government Benchmark Checklist and Data Form - Level 1

#### **Level 1 – Getting Started** Objective: Awareness of climate hazards and vulnerability with early adaptation actions initiated. **Benchmarks Brief Description of Achievements** ☐ CCA team organized and trained to facilitate local early action planning Community outreach on climate change issues and early actions conducted ☐ Local climate vulnerability assessment (qualitative) conducted □ Indicators (social and natural) of climate impacts and adaptation actions identified and baseline assessment conducted Timeline for implementation of early adaptation actions developed ☐ At least 2 early adaptation actions planned and initiated

#### Local Government Benchmark Checklist and Data Form – Level 2

### Level 2 – Laying a Solid Foundation

**Objective:** Climate adaptation measures integrated into plans and programs with regular funding allocated to sustain implementation of early adaptation actions with monitoring

tu	funding allocated to sustain implementation of early adaptation actions with monitoring			
	Benchmark	Brief Description of Achievements		
	Local partnerships			
	established to			
	support			
	adaptation			
	Stakeholder			
	outreach on local			
	early adaptation			
	plans and			
	adaptation			
	measures			
	conducted			
	Local climate			
	vulnerability			
	assessment			
	updated and			
	refined			
	(quantitative)			
	Early actions and			
	timeline for			
	implementation reviewed and			
	updated Local early action			
Ш	measures			
	incorporated into			
	plans and			
	programs			
	At least 4 early			
	adaptation actions			
	implemented with			
	measured success			
	Monitoring of			
	climate impacts			
	and adaptation			
	strategies			
	conducted			

#### Local Government Benchmark Checklist and Data Form - Level 3

#### **Level 3 – Responding to Changing Conditions Objective:** Climate adaptation mainstreamed into policies, plans, programs and decision making processes across all sectors with monitoring, measured results, and positive returns **Brief Description of Achievements Benchmarks** □ National, regional, and international partnerships established to support long term adaptation □ CCA mainstreamed into policies, plans, and programs ☐ At least 6 early adaptation actions implemented with measured success ☐ Monitoring of climate impacts and adaptation strategies conducted and to adapt and improve management

# BENCHMARKS FOR CLIMATE CHANGE ADAPTATION IN THE CORAL TRIANGLE (FROM REAP-CCA (CTI-CFF 2011)

Level 1 – Getting Started	Level 2 – Laying a Solid	Level 3 – Responding to
Level 1 Getting Started	Foundation	Changing Conditions
Objective: Awareness of	Objective: Climate	Objective: Climate
climate hazards and	adaptation measures	adaptation mainstreamed
vulnerability with early	integrated into plans and	into policies, plans,
adaptation actions initiated.	programs with regular	programs and decision
	funding allocated to sustain	making processes across all
	implementation of early	sectors with monitoring,
	adaptation actions with	measured results, and
	monitoring	positive returns.
☐ CCA team organized and	☐ Local partnerships	☐ National, regional, and
trained to facilitate local	established to support	international
early action planning	adaptation	partnerships established
☐ Community outreach on	☐ Stakeholder outreach on	to support long term
climate change issues	local early adaptation	adaptation
and early actions	plans and adaptation	☐ CCA mainstreamed into
conducted	measures conducted	policies, plans, and
☐ Local climate	☐ Local climate vulnerability	programs
vulnerability assessment	assessment updated and	☐ At least 6 early
(qualitative) conducted	refined (quantitative)	adaptation actions
☐ Indicators (social and	☐ Early actions and timeline	implemented with
natural) of climate	for implementation	measured success
impacts and adaptation	reviewed and updated	☐ Monitoring of climate
actions identified and	☐ Local early action	impacts and adaptation
baseline assessment	measures incorporated	strategies conducted
conducted	into plans and programs	and to adapt and
☐ Timeline for	☐ At least 4 early	improve management
implementation of early	adaptation actions	
adaptation actions	implemented with	
developed	measured success	
☐ At least 2 early	☐ Monitoring of climate	
adaptation actions	impacts and adaptation	
planned and initiated	strategies conducted	

#### **Description of Level 1 Benchmarks: Getting Started Level 1- Getting Started** Objective: Awareness of climate hazards and vulnerability with resilience-building best practices initiated. Benchmarks for Description **Selected Guides and Tools** Local **Implementation** LEAP Guide – Step 1 CCA team Is there an established group of people who will plan and implement early actions for climate adaptation? organized The local "CCA" team should be a multi-sectoral and and trained multidisciplinary group that can support the integration of to facilitate early actions on climate adaptation into (existing/new) local early local plans, policies, and programs. The team may be an action existing body or a new one depending on the local planning situation and needs. An illustrative team composition may include: local planning officer, finance officer, and sectoral specialists. The team should include representatives from government, nongovernmental organizations, and the private sector and represent a balance of gender and social groups in your community. The team or members of the team should have some training or orientation on climate change issues and adaptation strategies. Is the community aware climate change and impacts? LEAP Guide – Step 2 Community Community education and outreach should cover the outreach on following topics: (1) What is climate change? (2) How climate change does it impact our lives? and (3) What can be done to adapt to climate change? Education and outreach issues and activities may include community or village meetings, early actions orientations, inclusion in school curriculum or special conducted school presentations, outreach materials and activities to illustrate the impacts of climate change. What are the observed and potential impacts of climate LEAP Guide – Step 3 Local change in our community? Vulnerability of climate A qualitative vulnerability assessment can provide **Tropical Pacific** vulnerability important information about climate impacts in the Fisheries and assessment (qualitative) community. Assessing vulnerability involves identifying Aquaculture to the degree of exposure and sensitivity of people, natural Climate Change (Bell conducted resources, and the built environment to climate hazards et al., 2011) Climate Change and the capacity of the these resources to adapt climate change. Vulnerability Assessment and Adaptation Planning for Mangrove Systems (Ellison 20012) What indicators of climate change should be monitored LEAP Guide - Step 2, Indicators locally? 3, 4, and Appendix B (social and

Indicators and baseline conditions need to be established

natural) of

Participatory

#### **Description of Level 1 Benchmarks: Getting Started**

#### **Level 1- Getting Started**

Objective: Awareness of climate hazards and vulnerability with resilience-building best practices initiated.

climate impacts and adaptation actions identified and baseline assessment conducted in order to monitor change over time. Monitoring change in one or more variables can provide valuable information to understanding the changing conditions and impacts of climate change. Local universities can provide assistance in establishing sentinel sites, monitoring key variables, and reporting results. Some of the variables will require specific technology and standardized methods to monitor such as sea surface temperature and ocean acidification. Other variables, such as location and extent of coastal flooding may be monitored by communities following simple protocols.

Monitoring, Evaluation, Reflection and Learning for Community-based Adaptation: PMERL Manual: A Manual for Local Practitioners (Ayers et al. 2012) Making Adaptation Count Concepts and Options for Monitoring and Evaluation of Climate Change Adaptation (Spearman and McGray 2011) Desk Review: Evaluation of Adaptation to Climate Change from a Development Perspective (McKenzie et al. 2008)

 Timeline for implementa tion of early adaptation actions developed

# What early actions should be taken to reduce vulnerability?

Early actions encompass a broad range of best practices designed to build coastal community resilience to climate change. Early actions may include discrete actions to reduce exposure (e.g. establishing coastal setbacks for new development), reduce sensitivity (e.g. reduce non-climate stressors such as overfishing, pollution) and increase adaptive capacity (e.g. establishing early warning systems for disaster management). A timeline of early actions provides a phased implementation approach and highlights priorities that should be initiated

LEAP Guide - Step 4; Appendix A Vulnerability of Tropical Pacific Fisheries and Aquaculture to Climate Change (Bell et al., 2011) Climate Change Vulnerability Assessment and **Adaptation Planning** for Mangrove Systems (Ellison 20012) Biophysical principles for designing resilient networks of marine

### **Description of Level 1 Benchmarks: Getting Started**

Level 1- Getting Started  Objective: Awareness of climate hazards and vulnerability with resilience-building best practices initiated.		
At least two early adaptation actions planned and initiated	What early adaptation actions should we initiate? Early adaptation actions are designed to address the dual goals of sustainable development and risk reduction. This means balancing social, economic, and environmental objectives and reducing risk from climate change and other hazards. Early adaptation actions should meet these objectives through design and implementation.	protected areas to integrate fisheries, biodiversity and climate change objectives in the Coral Triangle (Fernandez et al. 2012)  LEAP Guide — Appendix A  Adapting to Coastal Climate Change: A  Guidebook for Development  Planners (USAID 2009)  Locally-Managed Marine Areas: A guide to supporting community-based adaptive management (Govan et al., 2008)  Principles and Practice in EBM - A Guide for Conservation  Practitioners in the Western Tropical Pacific (Clarke and

#### **Description of Level 2 Benchmarks - Laying a Solid Foundation Level 2 – Laying a Solid Foundation** Objective: Climate adaptation measures integrated into plans and programs with regular funding allocated to sustain implementation of early adaptation actions with monitoring **Benchmarks for** Description **Guides and Tools** Local **Implementation** Public-Private-Local What types of partnerships should be explored? partnership Collaboration between different levels of government, Partnership private sector, academic institutions, and Handbook (ADB nongovernmental organizations is needed to build coastal established 2008) community resilience to climate change. Government to support agencies, nongovernmental organizations, and academic adaptation institutions can by tapped to provide training and technical and financial assistance to develop, implement, and monitor efforts in sustainable development, coastal resource and fisheries management, emergency response, and risk assessment. Examples of resilience-building best practices that require collaboration and partnerships include: scaling up marine protected area management to a marine protected area network or fisheries management unit, addressing vulnerability of major roads, ports, and harbors to climate change, or establishing early warning systems for climate change and hazard conditions. Stakeholder Why conduct outreach to stakeholders on local early LEAP Guide – Step 2 adaptation plans? outreach on Adaptation measures may have far reaching implications local early on social and cultural ties and impact livelihoods. adaptation plans and Stakeholders need to be engaged in reviewing adaptation adaptation options and providing inputs to improve implementation. Engaged stakeholders should include people with measures conducted economic and social interests in the resource, minority groups, and both men and women. What are the observed and potential impacts of climate LEAP Guide – Step 3 Local climate change in our community? and 4 A quantitative vulnerability assessment can be used to vulnerability A Framework for describe specific risks to key assets from climate change. assessment Social Adaptation to Assessing vulnerability involves identifying the degree of updated Climate Change: exposure and sensitivity of people, natural resources, and and refined **Sustaining Tropical** the built environment to climate hazards and the capacity (quantitativ Coastal of the these resources to adapt climate change. e) Communities and Industries (Marshall et al., 2010) What early actions should be taken to reduce LEAP Guide - Step 4 Early actions and vulnerability? timeline for Early actions should be reviewed and updated to response implementa to changing climate changes and vulnerability. Early

actions may include discrete actions to reduce exposure

tion

#### **Description of Level 2 Benchmarks - Laying a Solid Foundation**

#### Level 2 - Laying a Solid Foundation Objective: Climate adaptation measures integrated into plans and programs with regular funding allocated to sustain implementation of early adaptation actions with monitoring **Benchmarks for** Description **Guides and Tools** Local **Implementation** reviewed (e.g. establishing coastal setbacks for new development), and reduce sensitivity (e.g. reduce non-climate stressors such updated as overfishing, pollution) and increase adaptive capacity (e.g. establishing early warning systems for disaster management). Emphasis should be placed on integrating early actions into existing policies, plans, and programs rather than creating new ones (laws to better manage shoreline development, permit systems, CZM plans, etc). LEAP Guide - Step 4 Why should local early adaptation measures be Local early adaptation incorporated into plans and programs? and Appendix A Early adaptation measures will cover a range of sectors measures from public services, economic development, and natural results resource management. These measures should be incorporate incorporated into existing plans and programs to ensure d into plans that funding and implementation mechanisms are and available. programs LEAP Guide - Step 4 ☐ At least 4 What adaptation actions should we initiate? early Adaptation actions are designed to address the dual goals and Appendix A adaptation of sustainable development and risk reduction. This Locally-Managed means balancing social, economic, and environmental actions Marine Areas: A objectives and reducing risk from climate change and implemente guide to supporting d with other hazards. Resilience-building best practices meet community-based measured these objectives through design and implementation. adaptive success management (Govan et al., 2008) How Resilient is your Coastal Community? Guide for Evaluating Coastal Community Resilience US IOTWS (2007)What monitoring should be conducted to evaluate the LEAP Guide - Step 2, Monitoring effectiveness of adaptation measures over time? of climate 3, 4, and Appendix B Changing climate conditions means the impacts and impacts and SEM-Pacifika: adaptation measures to address these impacts needs to evaluation Socioeconomic be monitored and evaluated for effectiveness. Evaluation of monitoring is the process of review and analysis of all relevant data adaptation

### **Description of Level 2 Benchmarks - Laying a Solid Foundation**

### Level 2 – Laying a Solid Foundation

Objective: Climate adaptation measures integrated into plans and programs with regular funding allocated to sustain implementation of early adaptation actions with monitoring

allocated to sustain implementation of early adaptation actions with monitoring			
Benchmarks for	Description	Guides and Tools	
Local			
Implementation			
strategies conducted	and information required to determine if the set of adaptation measures is performing to expectation. The goal of the evaluation is to assess the performance of the adaptation measures in terms of their design and implementation.	guidelines for coastal managers in Pacific Island countries (Wongbusarakum et al., 2008)  Indictors to assess community-level social vulnerability to climate change: An addendum to SocMon and SEM-Pasifika regional socioeconomic monitoring guidelines (Wongbusarakum and Christy Loper 2011)	

#### **Description of Level 3 Benchmarks – Responding to Changing Conditions**

#### Level 3 - Responding to Changing Conditions Objective: Climate adaptation mainstreamed into policies, plans, programs and decision making processes across all sectors with monitoring, measured results, and positive returns. **Benchmarks for** Description **Guidance and Tools** Local **Implementation** What types of partnerships should be explored? Public-Private-□ National, Local adaptation efforts need to be integrated or regional, and Partnership linked with other subnational, national, regional, Handbook (ADB international or international programs to scale up adaptation 2008) partnerships established to to address medium and long-term priorities. support long Partners may include government agencies, term private sector, funding organizations. adaptation Adapting to Coastal ☐ CCA is What does mainstreaming climate adaptation Climate Change: A mean? mainstreame Guidebook for d into Mainstreaming is the integration of climate **Development Planners** policies, change risk assessments and adaptation (USAID 2009) measures into all plans, policies, and programs plans, and as a regular course of business. This means programs infrastructure, utilities, coastal development plans, agriculture, health, education, natural resource, and environmental plans, policies, and programs integrate consideration of climate change risks and adaptation measures. What adaptation measures should we initiate? LEAP Guide - Step 4 ☐ At least six Adaptation measures are designed to address and Appendix A early adaptation the dual goals of sustainable development and risk reduction. This means balancing social, actions implemented economic, and environmental objectives and with reducing risk from climate change and other hazards. Adaptation measures should meet measured these objectives through design and results implementation. LEAP Guide - Step 2, 3, What monitoring should be conducted to ☐ Monitoring of 4, and Appendix B evaluate the effectiveness of adaptation climate SEM-Pacifika: impacts and measures over time? Socioeconomic Changing climate conditions means the impacts adaptation monitoring guidelines and adaptation measures to address these strategies for coastal managers conducted impacts needs to be monitored and evaluated in Pacific Island and to adapt for effectiveness. Evaluation is the process of countries review and analysis of all relevant data and and improve (Wongbusarakum et information required to determine if the set of management al., 2008) adaptation measures is performing to Indictors to assess

#### **Description of Level 3 Benchmarks – Responding to Changing Conditions**

#### Level 3 – Responding to Changing Conditions Objective: Climate adaptation mainstreamed into policies, plans, programs and decision making processes across all sectors with monitoring, measured results, and positive returns. expectation. The goal of the evaluation is to community-level social vulnerability to climate assess the performance of the adaptation change: An addendum measures in terms of their design and to SocMon and SEMimplementation. Pasifika regional socioeconomic monitoring guidelines (Wongbusarakum and Christy Loper 2011)

#### Indicator 4.1.4:

Area of Mangroves (hectares)

Unit of Measure: Area in hectares

Indicator Description: The area of hectares is reported as the total national area of mangroves in

hectares based on national datasets.

Frequency: Every 3 years

Attributes for Indicator 4.1.4: Area of Mangrove				
Country	Indonesia   Malaysia   Papua New Guinea   Philippines   Solomon Islands   Timor-Leste			
Area of mangroves (hectare)	The total area of mangrove in hectares			
Source	Source/Provider for the data			
Validated	Yes   No   Unknown. If Yes, name of the person/organization validated the Level			
Notes	Additional notes/remarks			

# CCA TWG comments and decisions on Indicator 4.1.4 (31 May 2013):

- a. GLOMIS (Global Mangrove Database and Information System at glomis.com) would be a useful resource, but the CT Atlas already includes mangrove data.
- b. Each country should verify with their respective NCCs (National Coordination Committees) whether these are GLOMIS data, what scale was used and how current the data are
- c. The countries noted the need for information on how to access GLOMIS data.

Target 4.2 (Intermediate Result): Networked national centers of excellence on climate change adaptation for marine and coastal environments are established and in full operation

#### Indicator 4.2.1:

A national institution within each of the CT6 designated and networked at the regional level to address climate change adaptation coordinated with national government support

Unit of Measure: Center of excellence on CCA in each of the CT6

Frequency of monitoring: Annual

**Description** (extracted from the CTI-CFF RPOA for 2010-2020): A regional network of National Centers of Excellence on Climate Change Adaptation for Marine and CoastalEnvironments is established, with national centers operational in each CT country, designed to (i) improve understanding of future climate change impacts and related issues; and (ii) support comprehensive application ofeffective adaptation measures to mitigate these impacts, with a focus on biodiversity conservation and economicand livelihood needs of communities heavily dependent on marine and coastal resources.

These national centers of excellence will represent important steps toward fulfilling UNFCCC obligations of CT governments related to climate change adaptation. They are likely to take a variety of forms, and will build on existing mechanisms and designated focal points. The essential concept is to establish an effective "focal point" in each country for climate change adaptation measures for the marine and coastal environment, to facilitate data and information management (e.g., episodes of coral bleaching, eutrophication and Harmful Algal Bloom) and support coordinated action. For some countries, these centers may need to start quite modestly (e.g., working group, a virtual center, or an existing office or small unit designated within a relevant ministry). For other countries, a more complex and advanced model could be considered, even at the outset.

These national centers could coordinate the early capacity building activities needed, and coordinate the development of the National Adaptation Plans. Over time, they could be designed to (i) generate projections of climate change vulnerabilities and impacts related to coastal communities and marine and coastal resources—for the region as a whole (through collaborative efforts) and for specific geographies, drawing on advanced modeling tools; (ii) commission and support targeted research on adaptation strategies; (iii) provide practical training and various other forms of technical support for field applications and piloting of adaptation measures and resilience models; (iv) provide tools, case studies, and technical advice on ways to incorporate adaptation measures in governmental plans (e.g. spatial plans, poverty reduction strategies); and (v) provide communications tools on climate change and adaptation strategies.

National centers could be networked through a regional coordination mechanism of some kind (to be determined) and will collaborate with leading scientific institutions working on climate change adaptation issues.

Climate change adaptation measures will need to be specified as relevant for locations. Generally, adaptation will be measured through the incorporation of locally appropriate actions within local government development and resource management plans, and MPAs, as well as technical and financial support derived from national institutions designated to support adaptation to climate change.

Attributes for Indicator 4.2.1: 4.2.1 A national institution within CT6 designated and networked to address climate change adaptation coordinated with national government support			
Name of Institution/ Organization	Name		

Contact Information	Address   Telephone No   Fax No.   email address   website   link to existing database (if any)
Area of Operation	Indonesia   Malaysia   Papua New Guinea   Philippines   Solomon Islands   Timor-Leste   Regional   Global
Technical Support Areas	Policy   Climate Science and Modeling   Vulnerability Assessment   Adaptation Planning   Implementation   Monitoring & Evaluation   Training   Toolkits   Communication   Capacity Development
List of Projects	Project Name   Budget   Duration  Key Activities
List of Sites	Site Name   Local Government   Country
Source	Source/Provider for the data
Validated	Yes   No   Unknown. If Yes, name of the person/organization validated the Level
Notes	Additional notes/remarks about the MPA

# CCA TWG decisions on Indicator 4.2.1(31 May 2013):

- a. The original description of Indicator 4.2.1 (a national institution within CT6 designated and networked at the regional level to address climate change adaptation coordinated with national government support) is a more accurate measure of Target 4.2 (networked national centers of excellence on CCA for marine and coastal environments established and in full operation) and should be reinstated.
- b. The body agreed with Malaysia's [Mr. Mohamed Zaini Bin Abdul Rahman] observation that the original intent was for each country to designate one center of excellence for CCA that will be supported by government and the six CCA COE will be networked regionally to promote cross-training, information exchange etc. among the CT6, which can be hosted by any of the six COEs.)

#### A3-4. TERMS OF REFERENCE (TOR) OF THE CTI-CFF CCA TECHNICAL WORKING GROUP

(as adopted at the 3rd CTI-CFF CCA TWG formal meeting in Dili, Timor-Leste on 31 May 2013)

# Coral Triangle Initiative for Coral Reefs, Fisheries, and Food Security (CTI-CFF) Climate Change Adaptation Working Group: Structure and Operations

#### 1.0 Background

The Coral Triangle Initiative for Coral Reefs, Fisheries, and Food Security (CTI-CFF) is a unique multilateral partnership to maintain the biological diversity and the ecosystem services provided by marine and coastal resources that are particularly critical to income, livelihoods and food security of coastal communities and to support diversification strategies that build coastal communities resilience to climate change. The CTI-CFF Regional Plan of Action (RPOA) launched in 2009 by the leaders of the six Coral Triangle countries sets forth the achievement of climate change adaptation measures as one of five long-term goals for regional action. The five goals are: (1) strengthening management of seascapes; (2) application of ecosystem approach to fisheries management; (3) developing and strengthening the management of marine protected areas; (4) implementing climate change adaptation measures; and (5) protecting threatened marine species. These goals are supported by clear sets of actions and timelines to specifically address regional marine resource conservation and sustainability priorities. Regional actions on climate change adaptation (CCA) support the achievement of two targets to achieve Goal 4. The creation of technical working groups to facilitate progress on achieving these goals was approved at SOM5, along with a general Terms of Reference for all the TWGs.

# CTI ON CORAL REEFS, FISHERIES, AND FOOD SECURITY REGIONAL PLAN OF ACTION Goal 4: Climate Change Adaptation Measures Achieved

**Target #1**:Region-wide Early Action Plan for Climate Change Adaptation for the Nearshore Marine and Coastal Environment and Small Island Ecosystems developed and implemented by 2015

**Regional Action 1:** Identify the most important and immediate adaptation measures that should be taken across all Coral Triangle countries, based primarily on analyses using existing model by 2011

Regional Action 2: Identify the most important and immediate adaptation measures that could be taken in each CT country by 2011.

**Regional Action 3:** Complete and implement a Region-wide Early Action Plan for Climate Change Adaptation by 2015

Regional Action 4:Conduct capacity-needs assessments and develop capacity building programs on climate change adaptation measures by 2011

**Regional Action 5:** Mobilize financial resources to implement Region wide Early Action Plan for Climate Change Adaptation by 2011

Target #2: Networked national centers of excellence on climate change adaptation for marine and coastal environments are established and in full operation

**Regional Action 1:**Collaborate around the design and implementation of a Pilot Phase for National Centers of Excellence

(CTI-CFF RPOA 2009)

The development of the CTI Region-wide Early Action Plan for Climate Change Adaptation in the Coral Triangle (REAP) was facilitated by the CCA TWG which was adopted at the 7<sup>th</sup> Senior Officials Meeting (SOM7) in October 2011.

#### 2.0 Purpose and Tasks of the CCA TWG

The primary function of the CCA TWG, as provided by SOM6, is to provide technical inputs and recommendations to the Regional Secretariat and the National Coordinating Committees of the CT6 in achieving the over-arching goals that have been set forth in the RPOA. In addition, the CCA TWG will oversee implementation of the REAP. Generally as approved by the SOM6, the Working Groups shall:

- Lead regional/national technical advice for CT6/NCCs implementation of RPOA, REAP and regional CTI CCA initiatives.
- Provide a platform to build a shared understanding and capacity on CCA among CT6 through regional exchanges, workshops, program, and activities
- Oversee, coordinate, and monitor implementation of the REAP
- Coordinate and assist identification, compilation, and consultation of thematic issues in CT6.
- Communicate with CT6 focal points, experts, partners, and other groups on specific theme.
- Prepare technical and communication material on WG matters to be distributed to regional secretariat and CT countries.
- Link with Learning Networks, academia, and other relevant foras for collaboration

Specific tasks of the CCA TWG are provided in Annex 1 (A3-4a).

#### 3.0 Membership and Structure

- 3.1 <u>Membership.</u> The CCA TWG shall be composed of at least two representatives from each of the CT6 (Indonesia, Malaysia, Papua New Guinea, Philippines, Solomon Islands and Timor Leste), a representative from the Regional Secretariat and CTI-CFF partners. The NCC of CT6 countries shall designate representatives to the CCA TWG meetings. However, decision-making shall be lodged with the CT6 members.
- 3.2 Term of the Chair and Vice Chair. The term of the Chair and Vice Chair is staggered over two years. Starting on 01 January of the year, following the confirmation of the SOM. the CCA TWG will decide the subsequent Chair and Vice Chair who represent Southeast Asian and Pacific regions accordingly
- 3.3. <u>Transition</u>. The current CCA TWG Chair (Indonesia) and Vice-Chair (Solomon Islands) will retain their positions until December 2013. And that after December 2013 and confirmation by SOM9, the Vice-Chair (Solomon Islands) will serve a one-year term as Chair, and either Malaysia or the Philippines will serve a similar term as Vice-Chair. Thereafter, the Vice-Chair will take over as Chair and a new Vice-Chair will be elected.

Organizational structure of the CCA TWG showing lines of communication with other CTI bodies is provided in Annex 2 (A3-4b).

#### 4.0 Program Planning and Coordination

4.1 Regular CCA TWG meetings. The CCA TWG shall conduct at least one meeting annually to prepare the annual report and submit to the SOM. The schedule of the meetings will take into consideration planned CTI regional events and SOM / MM meetings. In addition to the annual meeting, conference calls may be arranged among the CCA TWG focal points to keep the CT6 abreast with the developments on the CCA TWG work plans and progress towards the overall CCA target across the CT6. The Chair shall inform the TWG focal points of the CT6

at least two weeks prior to the date of the conference call and the agenda. The tentative location of each TWG meeting shall be agreed upon during the meeting in the preceding year.

4.2 CCA TWG Annual Work Plan Preparation and Presentation to SOM. In coordination with and support from the CTI-CFF Regional Secretariat, the CCA TWG shall prepare an annual work plan showing directions and activities leading towards the successful completion of the priority actions set forth by SOM on CCA goal and targets. The CCA TWG shall encourage the support and participation of the CTI-CFF development partners and other TWGs in drawing the CCA TWG annual work plan.

Resource allocation needed to complete the activities presented in the annual work plan shall be integral in the work plan preparation. The funding sources from within the CT6 governments and development partner organizations will be identified and form part of the presentation of the work plan to SOM.

- 4.3 <u>Collaboration with other TWGs.</u> The CCA TWG shall coordinate and collaborate with other CTI TWGs and the Regional Secretariat in the planning and conduct of regional priority actions. The Chair and/or Vice Chair shall be responsible to coordinate with the Chairs and/or Vice Chairs of other TWGs.
- 4.4 Collaboration with Technical Experts and Supporting Institutions and Organizations. The CCA TWG shall invite and duly recognize the technical experts and supporting institutions (e.g. academe and research organizations) as technical advisers to the TWG. The Regional Secretariat shall assist the CCA TWG in putting together a pool of technical advisors which will be called on for specific questions or issues. The specific functions of the technical advisors are:
  - To provide technical support in the compilation, review and analysis of data/information and provide decision support regarding issues relating to RPOA CCA goal and targets
  - To provide technical support in the preparation of communication messages including press releases, and other information and communication materials
  - To guide the preparation and/ or review concept notes and or funding applications
  - To guide the preparation of reports of CTI regional activities concerning CCAs
- 4.5 Monitoring and Reporting of Progress. The CCA TWG will follow regional CTI M&E and reporting requirements. The CCA TWG shall collect and collate data on the CCA-related indicators in the M&E system from the NCCs to track and report on progress on the CCA goal and targets. The CCA TWG shall review and provide inputs to the CCA Section of the State of the Coral Triangle Report (SCTR).

#### 5.0 Mode of Decision-making

- 5.1 <u>Consensus is the preferred mode of decision-making but under "certain</u> conditions", voting by majority. Only CT6 countries can vote. Each country has one vote. In cases where the TWG cannot reach a decision, the Regional Secretariat may be called upon to give an opinion.
- 6.0 Administrative Support to the CCA TWG.

The administrative support for the TWG shall be provided by the country chairing the TWG. Coordination with other CT6 countries pertaining to schedules of activities, collaboration with other countries and other related activities should be coordinated with the regional secretariat.

#### 7.0 Financial Arrangements

The CCA TWG will extend assistance in mobilizing financial resources in support to the implementation of the annual work plan as well as in the operations of the TWG.

Endorsed, this 25th Day of October 2012 in Jakarta, Indonesia

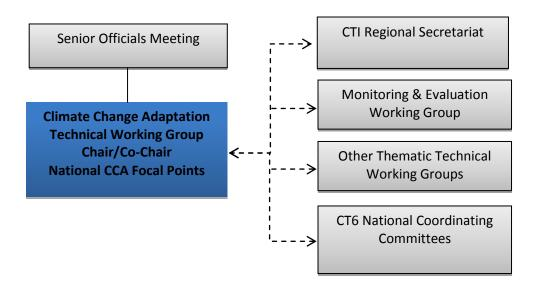
# A3-4a. CCA TWG TOR Annex 1: CCA TWG Functions and Tasks

# **CCA TWG Functions and Tasks**

TWG Function	Tasks	Timing
Planning & Coordination	3	
Capacity Building	<ul><li>Conduct regional exchanges and workshops</li><li>Attend fora on CCA</li></ul>	As needed
Monitoring & Evaluation	<ul> <li>Monitor progress of CCA indicators</li> <li>Track and report on implementation of the CCA goal, targets, and activities</li> <li>Collaborate with the CT Atlas in drawing the relevant map data layers as well as non-spatial attribute data</li> </ul>	Annually
Reporting	<ul> <li>Prepare and review the CCA TWG inputs to the CTI Annual Progress Report</li> <li>Provide inputs and review of the regional State of the Coral Triangle Report especially the chapters relating to the CCA goal and targets</li> </ul>	Every 3 years (?)

# A3-4b. CCA TWG TOR Annex 2: Organizational Structure and Lines of Communication

# **Organizational Structure and Lines of Communication**



# A4: REGIONAL AND NATIONAL CCA TIMELINES

# A. **REGIONAL SECRETARIAT**

2009	2010	2011	2012	2013
CTI Leaders'	CCA REXI → Draft	Progress report of	CCA TWG report	REX3 on CCA/CCA
Declaration on CFF	framework for CCA	CCA TWG at	to SOM8 (Nov 24,	TWG meeting (29-
(May)	EAP and TWG	SOM7 (25-27 Oct,	Kuala Lumpur) –	31 May, Dili, Timor-
	establishment	Jakarta, Indonesia)	CCA indicators,	Leste) → CCA
			CCA TWG TOR for	regional and national
			review	roadmaps; TWG
				sustainability plan
Joint communique	RPW on CCA	CCA REX2	Endorsement at	CCA LEAP Guide
on CCA	Target I (REAP)	(Solomon Islands) →	SOM8 of celebration	released at REX3
	Action I (17-19	CCA-REAP	of CT Day every 9	
	May)		Jun (Nov 24, KL,	
			Malaysia) → CCA	
			actions (local)	
SOM5/MM2 –	CCA Progress	1st Regional CTI	2ndRegional CTI	
Honiara, Solomon	Report to SOM6	CCA for Coastal	CCA for Coastal	
Islands (17-18 Nov)	(10-12 Nov,	Communities	Communities	
	Manado, Indonesia)	Course (19-29 Sept	Course and ToT (30	
		2011: PNG)	Jan – 8 Feb 2012:	
			Philippines)	
CTI-CFF rules on			Version I CCA	
UNFCC decision on			LEAP Guide	
SOM4 (22 Oct)			Released (March	
			2012) – Pilot testing	
			in CT6 Begins	
Commitment to				
include CFF in CCA				
RPOA Goal 4				
endorsement (May)				

# B. INDONESIA

<b>←</b>	2009	2010	2011	2012	2013	<b>→</b>
National						
Vulnerability a	ssessment (macr	0)				
	Presidential			Storm event/	Int'l	
	decree			warning	symposium on	
					CCA related	
					to CTI-CFF	
	1 22 2			664	(Jul)	
	Institutional			CCA	Flood	
	developments			information	occurrence	
				and directory involving 14		
				ministries and		
				agencies (269		
				activities,		
				projects &		
				programs)		
	National	Lesser Sunda	LEAP Training	, ,	Disaster	
	policies and	MPA network	and ICATCH		mitigation and	
	laws	design and			climate change	
		adoption by			adaptation	
		MMAF			information	
					system (14	
					provinces)	
	Coral					
Local	bleaching					
(2007) SLR		Dovolopment	of coastal village	rosiliones (22 di	stricts and cities)	
occurrence		Development C	oi coastai viilage	resilience (22 dis	stricts and cities)	
Occurrence	Vulnerability as	sessment (provi	ncial, district, cit	ies)		
	, amerasme, as	(p. 0 ).	LEAP Training		(14)Establishm	
			and ICATCH		ent of local	
			(Provinces—		(provincial/	
			NTB and		district) task	
			SULTENGG;		force	
			Regional –			
			MINAHASA)			
			Climate-based			
			village			
			program			
			development			
			(PROKLIM) –			
			1000 villages			

# C. MALAYSIA

2009	2010	2011	2012	2013	<b>→</b>
National					
	National Policy		Participation in	Status of the	
	on Climate		2 <sup>nd</sup> CCA ToT	Coral Triangle	
	Change		(Manila,	Report	
			Philippines)		
	National Green		Climate change	National	
	Technology		national focal	Workshop on	
	Policy		points set up	CCA toolkits	
	National Coastal				
	Zone Physical				
	Plan				
	Malaysia Green				
	Technology and				
	Climate Council				
	established				
Local	LICHAR				
Integrated	ISMP – Pulau		National Coastal	Case study LEAP	
Shoreline	Labuan, Sabah		Vulnerability	toolkit	
Management			Index (2 locations –	(Semporna PCA)	
Plan (ISMP) –					
Negeri Sembilan			Sabah,		
	CID anaisation		Terengganu)	1 1	
	SLR projection		Case study: CIVAT toolkit	2014	on CCA toolkit→
	(research)			2014	
			(TMP) Review of		
			integrated coastal zone		
			management		

# d. **PNG**

2009	2010	2011	2012	2013	<b>→</b>
National					
	PNG Marine Program 2010- 14 (adoption from RPOA)	GoPNG support CCA work – DEC/OCCD/NF A, TNC/WWF/CI/ WFS (CTSP) – (May-Oct)	Implementation of CC projects (MARSH – mangroves; CCAP – infrastructure)	Implementation of CC projects (MARSH – mangroves; CCAP – infrastructure) → 2014  Implementation of CC project (GFDRR – transport and agriculture) → 2014	
	CCA TWG established (Sep)	Hosting of CTI CCA for coastal communities course and TOT (SI, PNG) – (Sep)	Implementation of CC project (GFDRR – transport and agriculture)		
	CCA sites prioritized (Manus, WNBP, Milne Bay, Madang, New Ireland (Jun/Jul)	Implementation of CCA projects – IFPRI Fisheries and Agriculture (Mar-Oct)	Development of climate change policy	Development of climate change policy	
	CCDS developed (Aug)			Review of PNG Marine Program – CCA activities, LEAP	
	NCC decision on confirmed demo sites (Manus, Kimbe, Western Province)				
	Participation in Ist REX, ANCOL, review of country policies (Oct) Rhode Island				
	training (Jun)				

# E. PHILIPPINES

2009	2010	2011	2012	2013
National				
Climate Change Act	CTI-CFF NPOA	National Climate	2012 Report on	
		Change Action	Ecological Footprint	
			of the Philippines	
	National Strategic		Payment for	
	Framework on		Ecosystem Services	
	Climate Change		and New Frontiers	
			in Conservation	
			Financing	
	CTI-CFF Regional		People's Survival	
	Business Summit		Fund	
			SCTR	
Local				
Typhoon Ondoy	Massive coral	Typhoon Sendong	Loss and damages	
	bleaching event		(UNFCC)	
Typhoon Pepeng			Typhoon	
			Pablo/Bopha	
Enhancing local				
government and				
stakeholder capacity				
for ecosystem based				
fisheries				
management				

# F. SOLOMON ISLANDS

<del>-</del>	2009	2010	2011	2012	2013
National					
(08) Climate change division established	NAPA developed (marine ecosystems and fisheries prioritized)	CTI-CFF NPOA	NCC established?	Climate change TWGs identified	
	CTI-CFF program launched (Country hosts SOM5/MM2)		National Protected Areas Act completed	National climate change policy launched (Jun)	
				SNC drafted (Dec) National climate change TWG endorsed by Cabinet	
Local					
(2007) Coral bleaching and coastal erosion evident	Heavy rainfall and flooding in Guadalcanal	Building the resilience of communities and their ecosystems to climate change in the Pacific (Aus CTI/TNC)	Climate change and development strategies for coastal communities of the Pacific CT countries – IFPRI (ADB CT Pacific)	Choiseul Province SPC/GIZ CCA Project launched	Tsunami event (Temotu Province)
(2008) Tsunami in Western Province		MESCAL launched		Gizo Integration Site: Implementation of CB vulnerability methodologies and strategies (WFC)	Regional Climate Change Project (WFC, ADB CT Pacific)
				Gizo Integration Site Regional climate-resilient MPA system (WWF)	Tropical cyclone (Feb)

# G. TIMOR-LESTE

2009	2010	2011	2012	2013
National				
CCA integrated into national curriculum	NAPA (GEF) Least Developed Countries Fund	ICAAI Capacity building to meteorology and other stakeholders	ICAAI Capacity building to meteorology and other stakeholders	ICAAI Capacity building to meteorology and other stakeholders
		CCA considerations integrated into Timor-Leste's strategic development plan	River catchment and marine productivity in Timor-Leste (ATSEA)	
		First CCA consortium (OXFAM, CARE and CARITAS), AUSAID		
Local				
	Raumoco Catchment Area Adaptation (Lautem District) – European Union Fund	VA Dili, Comoro water catchment (ADB)	SCONO? CCA Consortium (OXFAM, CARE, CARITAS/AUSAID)	Ecosystem-based Climate Change tool LEAP manual (CTSP)
	Omon rune		LEAP in COM (CSTP) CCA program (OXFAM, CARE, CARITAS consortium, and	
			local NGOs) Coastal habitat survey (COM- LAIVAI/ATSEA)	
			Integrated activity for village development plan NOAA Autonomous	
			Reef Monitoring System installed thermometer	
			Rapid marine assessment program (RAP) on possible impact of climate change on reefs and	
			fishes  PEMSEA mangrove reforestation in Liquica and Manatuto, Licasart?, Maumeta, Ma'atbat	

#### A5: LIST OF PRESENTATIONS

Presentations from the 3<sup>rd</sup> CCA Regional Exchange can be viewed electronically at the US CTI Support Program Integration Portal at <a href="www.uscti.org">www.uscti.org</a> under the Workspaces Section. Photos from the Exchange can also be viewed at the Document Library Section under the Photo Gallery folder and Events sub-folder. To access the portallog in through username: **coral** and password: **triangle** (non-case sensitive).

- 1) Adaptation in the Coral Triangle: From REAP to LEAP Ms Britt Parker (NOAA)
- 2) Overview Presented by: Mr. William Jatulan (USCTI)
- 3) Country Reports Indonesia Malaysia PNG Philippines

Solomon Islands Timor-Leste

- 4) Malaysia Case Studies Ejria Saleh
- 5) CTI-CFF M&E System and the CCA Indicators Presented by: Dr. Catherine Courtney (USCTI)
- 6) M&E Tables
  Presented by: Dr. Catherine Courtney (USCTI)
- 7) Regional CCA Roadmap Presented by: Mr. William Jatulan (USCTI)
- 8) CTI CCA Marketplace Presented by: Mr. Maurice Knight (CTSP)
- 9) Partnership Opportunities Presented by: Mr. Arwandrija Rukma (CTI-CFF Interim Regional Secretariat)
- 10) TA-7753 Strengthening Coastal and Marine Resources Management in the Coral Triangle of the Pacific (Phase 2) Presented by: Mr. Raoul Cola (ADB)